

February 2023

# London Luton Airport Expansion

Planning Inspectorate Scheme Ref: TR020001

Volume 5 Environmental Statement and Related Documents  
**5.03 Chapter 7 Air Quality Figures 7.1 - 7.3a**

Application Document Ref: TR020001/APP/5.03

APFP Regulation: 5(2)(a)

**The Planning Act 2008**

**The Infrastructure Planning (Applications: Prescribed Forms and Procedure) Regulations 2009**

**London Luton Airport Expansion Development Consent Order 202x**

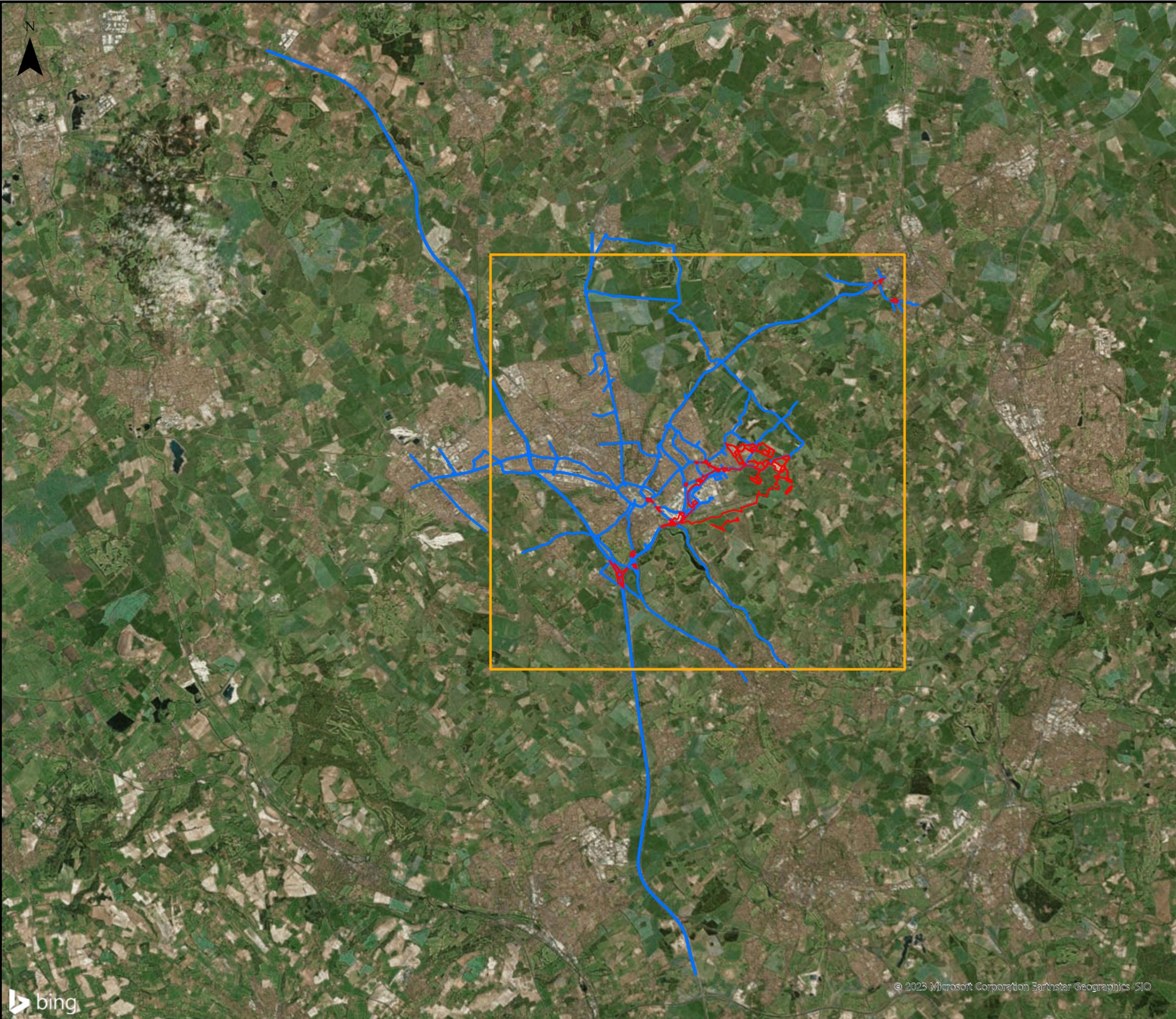
---

**5.03 ENVIRONMENTAL STATEMENT CHAPTER 7 AIR QUALITY FIGURES 7.1 – 7.3a**

---

<b>Regulation number:</b>	Regulation 5(2)(a)
<b>Planning Inspectorate Scheme Reference:</b>	TR020001
<b>Document Reference:</b>	TR020001/APP/5.03
<b>Author:</b>	Luton Rising

<b>Version</b>	<b>Date</b>	<b>Status of Version</b>
Issue 01	February 2023	Application issue



This drawing may contain mapping by permission of Ordnance Survey on behalf of HMSO © Crown Copyright and database rights 2022 Ordnance Survey 0100031673  
 All structure positions are indicative. The proposed works will be subject to detailed design development. The changes will be within limits of deviation specified in the Development Consent Order.

**Legend**

- Order Limits
- Grid Area
- Affected Road Network (ARN)

First Issue	AB	SB	CS	11/11/22	P01
Revision History	Drawn	Checked	Approved	Date	Rev.

**Luton Rising** Our airport. Our community. Our planet.

Luton Rising  
 Hart House Business Centre  
 Kimpton Road, Luton, LU2 0LA  
[www.lutonrising.org.uk](http://www.lutonrising.org.uk)

**London Luton Airport Expansion  
 Development Consent Order**

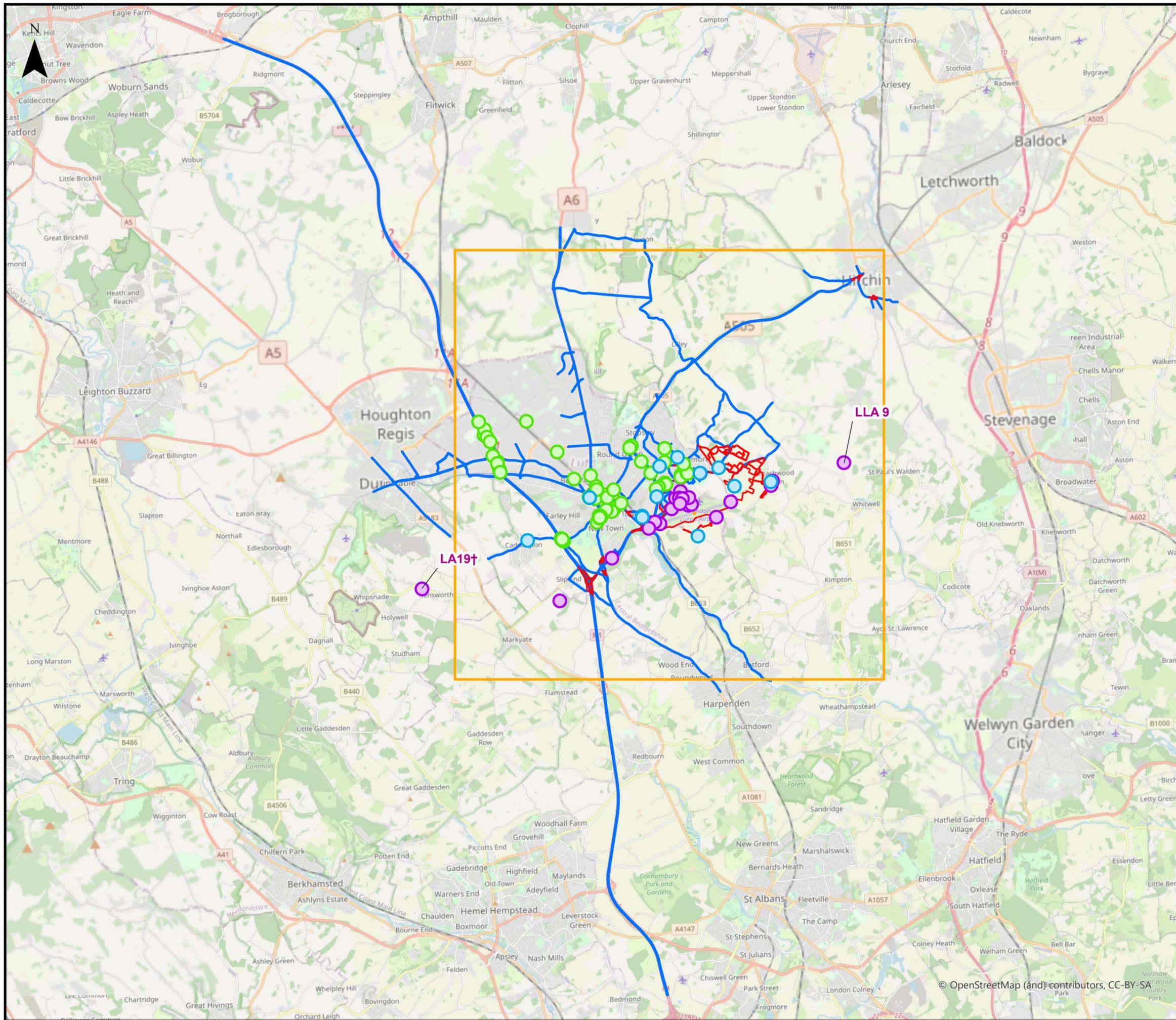
Drawing Title  
 Figure 7.1 Study Area and Affected Road Network (ARN)

Purpose of issue <b>SUITABLE FOR INFORMATION</b>				Suitability S2	
Drawn AB	Checked SB	Approved CS	Date 11/11/22	Scale 1:130,000	Size A3

DCO Application Ref. TR020001	APFP Regulation APFP 5(2)(a)	DCO Document Ref. TR020001/APP/5.03
----------------------------------	---------------------------------	--

Drawing Number LLADCO-3C-ARP-00-00-DR-YE-0073	Revision P01
--	-----------------





This drawing may contain mapping by permission of Ordnance Survey on behalf of HMSO © Crown Copyright and database rights 2022 Ordnance Survey 0100031673

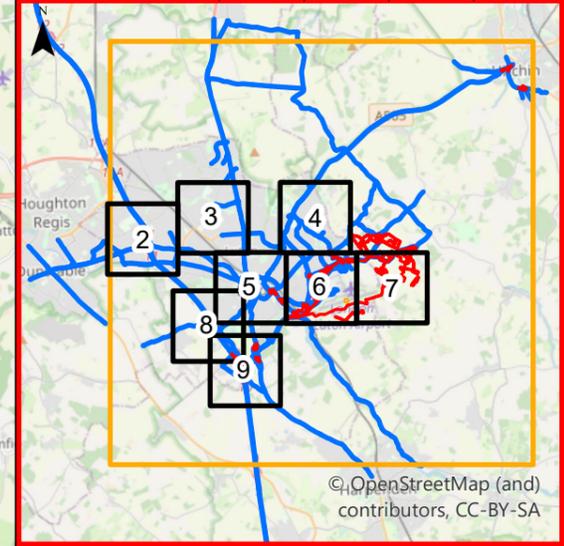
All structure positions are indicative. The proposed works will be subject to detailed design development. The changes will be within limits of deviation specified in the Development Consent Order.

**Legend**

- Order Limits
- Grid Area
- Affected Road Network (ARN)
- Luton Rising
- LBC (Luton Borough Council)
- London Luton Airport Operations Limited (LLAOL)

Symbol	Definition
*	Tube moved to new location part way through 2019.
	Tube moved to new location prior to the start of the year.
†	Monitoring discontinued at location prior to 2019, data provided for legacy purposes.
§	Insufficient data capture for the full calendar year to generate meaningful annual mean concentration for 2019 (i.e. data capture <25%).

First Issue	AB	SB	CS	01/02/23	P01
Revision History	Drawn	Checked	Approved	Date	Rev.



**Luton Rising**  
 Our airport. Our community. Our planet.  
 Luton Rising  
 Hart House Business Centre  
 Kimpton Road, Luton, LU2 0LA  
 www.lutonrising.org.uk

**London Luton Airport Expansion Development Consent Order**

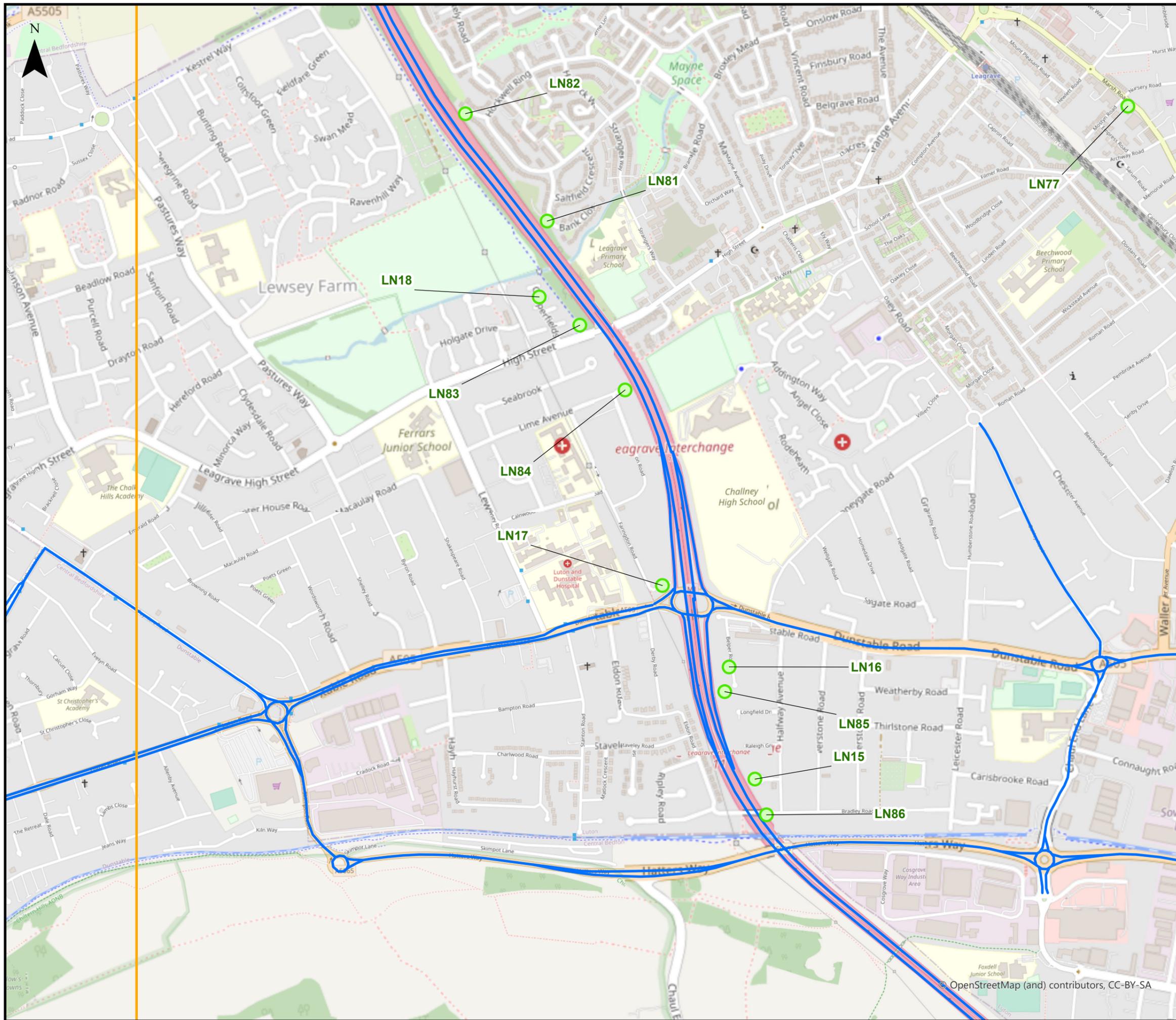
Drawing Title  
 7.2a Air quality monitoring undertaken by Luton Borough Council (LBC), Luton Rising and London Luton Airport Operations Limited (LLAOL)  
 Page: 1 of 9

Purpose of issue				Suitability	
<b>SUITABLE FOR INFORMATION</b>				S2	
Drawn	Checked	Approved	Date	Scale	Size
AB	SB	CS	01/02/23	1:125,000	A3

DCO Application Ref.	APFP Regulation	DCO Document Ref.
TR020001	APFP 5(2)(a)	TR020001/APP/5.03

Drawing Number	Revision
LLADCO-3C-ARP-00-00-DR-YE-0074	P01
Project - Phase - Originator - Asset/Zone - Sub Asset - Type - Discp. - Number	

© OpenStreetMap (and) contributors, CC-BY-SA



This drawing may contain mapping by permission of Ordnance Survey on behalf of HMSO © Crown Copyright and database rights 2022 Ordnance Survey 0100031673

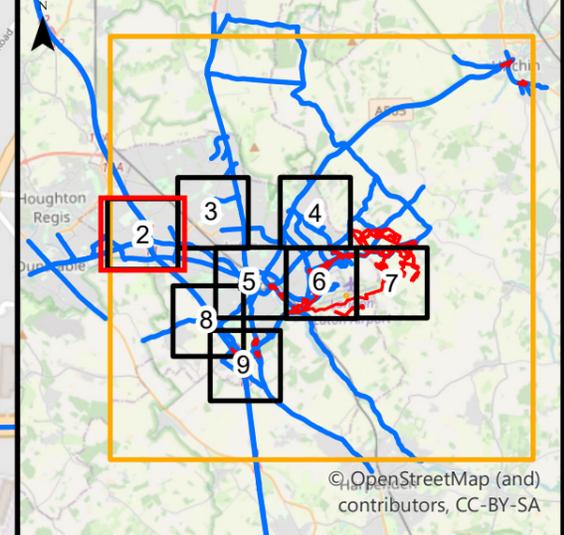
All structure positions are indicative. The proposed works will be subject to detailed design development. The changes will be within limits of deviation specified in the Development Consent Order.

**Legend**

- Order Limits
  - Grid Area
  - Affected Road Network (ARN)
- Diffusion tubes**
- Luton Rising
  - LBC (Luton Borough Council)
  - London Luton Airport Operations Limited (LLAOL)

Symbol	Definition
*	Tube moved to new location part way through 2019.
	Tube moved to new location prior to the start of the year.
†	Monitoring discontinued at location prior to 2019, data provided for legacy purposes.
§	Insufficient data capture for the full calendar year to generate meaningful annual mean concentration for 2019 (i.e. data capture <25%).

First Issue	AB	SB	CS	01/02/23	P01
Revision History	Drawn	Checked	Approved	Date	Rev.



**Luton Rising**  
 Our airport. Our community. Our planet.  
 Luton Rising  
 Hart House Business Centre  
 Kimpton Road, Luton, LU2 0LA  
 www.lutonrising.org.uk

**London Luton Airport Expansion Development Consent Order**

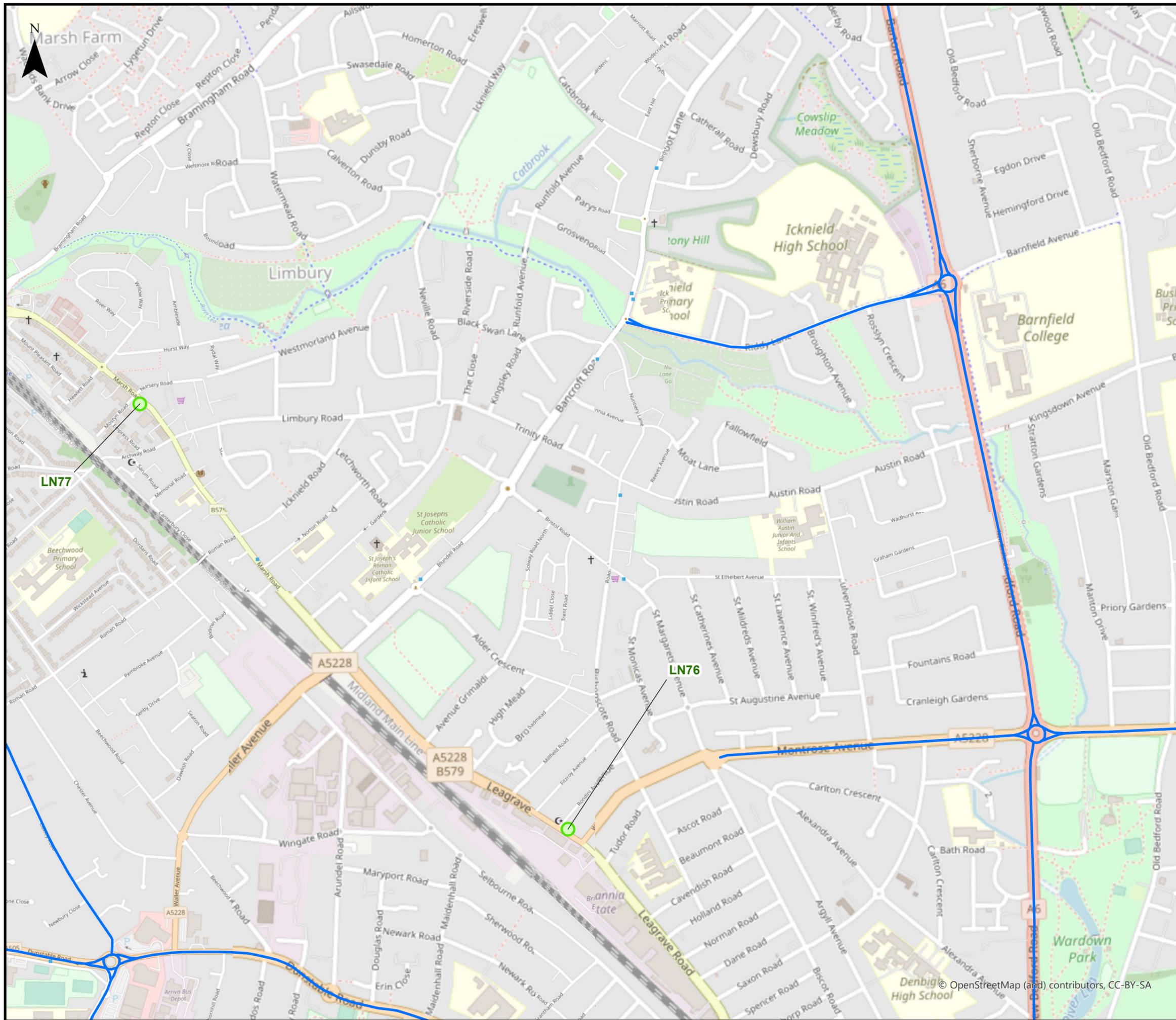
Drawing Title  
 7.2a Air quality monitoring undertaken by Luton Borough Council (LBC), Luton Rising and London Luton Airport Operations Limited (LLAOL)  
 Page: 2 of 9

Purpose of issue				Suitability	
SUITABLE FOR INFORMATION				S2	
Drawn	Checked	Approved	Date	Scale	Size
AB	SB	CS	01/02/23	1:9,000	A3

DCO Application Ref.	APFP Regulation	DCO Document Ref.
TR020001	APFP 5(2)(a)	TR020001/APP/5.03

Drawing Number	Revision
LLADCO-3C-ARP-00-00-DR-YE-0074	P01

Project - Phase - Originator - Asset/Zone - Sub Asset - Type- Discp. - Number



This drawing may contain mapping by permission of Ordnance Survey on behalf of HMSO © Crown Copyright and database rights 2022 Ordnance Survey 0100031673

All structure positions are indicative. The proposed works will be subject to detailed design development. The changes will be within limits of deviation specified in the Development Consent Order.

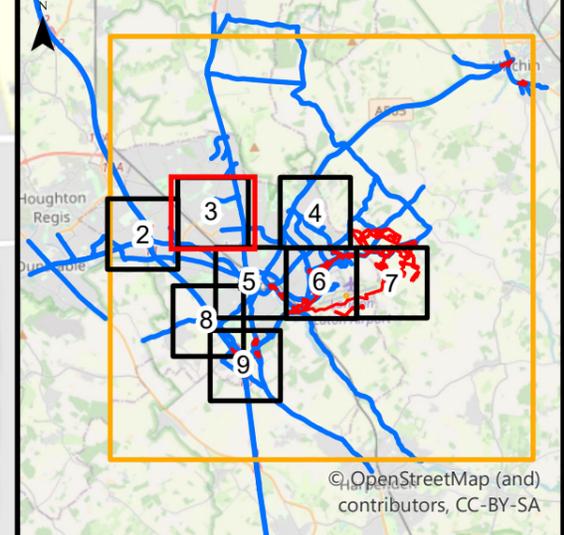
**Legend**

- Order Limits
- Grid Area
- Affected Road Network (ARN)
- Luton Rising
- LBC (Luton Borough Council)
- London Luton Airport Operations Limited (LLAOL)

**Diffusion tubes**

Symbol	Definition
*	Tube moved to new location part way through 2019.
	Tube moved to new location prior to the start of the year.
†	Monitoring discontinued at location prior to 2019, data provided for legacy purposes.
§	Insufficient data capture for the full calendar year to generate meaningful annual mean concentration for 2019 (i.e. data capture <25%).

First Issue	AB	SB	CS	01/02/23	P01
Revision History	Drawn	Checked	Approved	Date	Rev.



**Luton Rising**  
 Our airport. Our community. Our planet.  
 Luton Rising  
 Hart House Business Centre  
 Kimpton Road, Luton, LU2 0LA  
 www.lutonrising.org.uk

**London Luton Airport Expansion Development Consent Order**

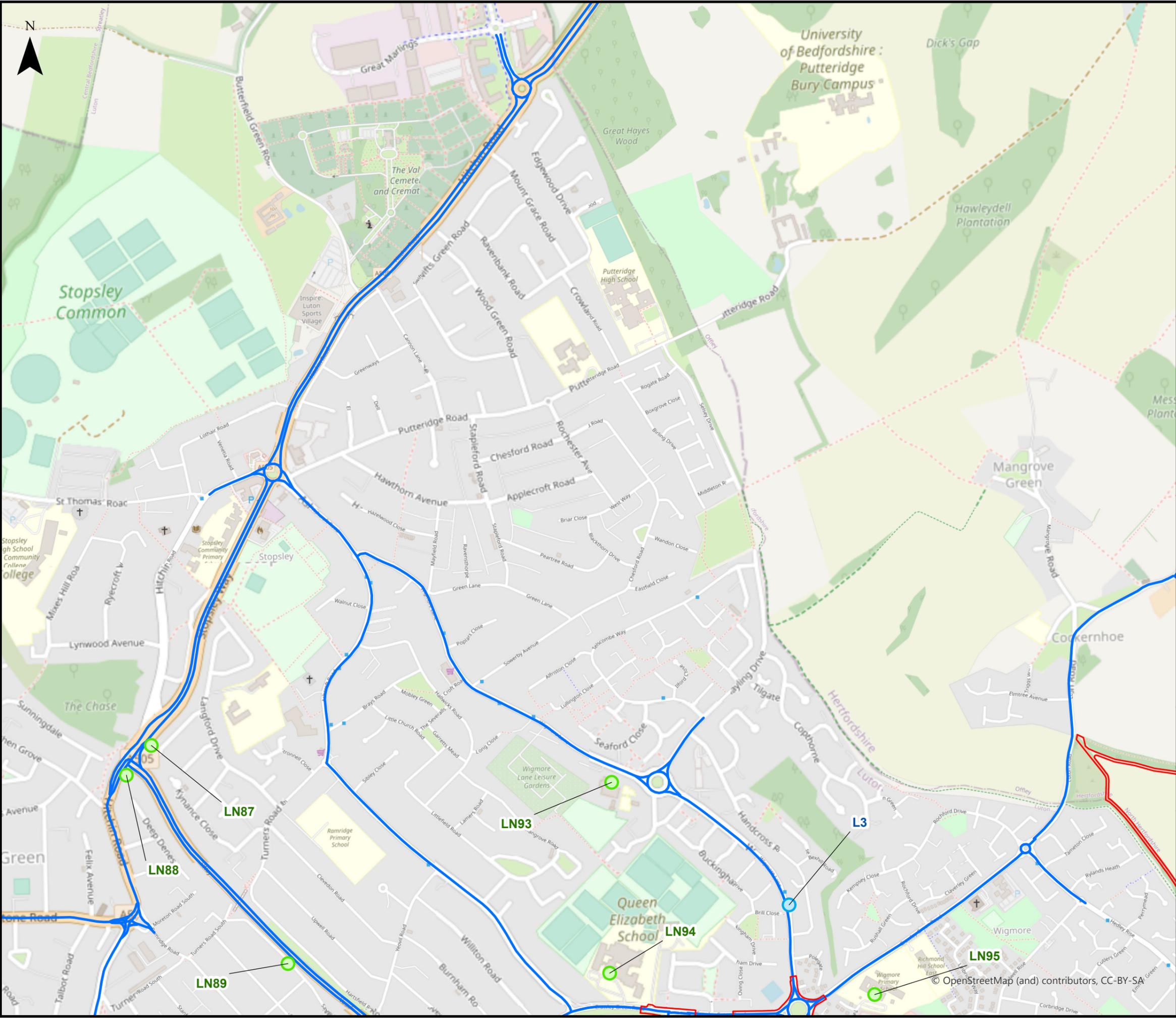
Drawing Title  
 7.2a Air quality monitoring undertaken by Luton Borough Council (LBC), Luton Rising and London Luton Airport Operations Limited (LLAOL)  
 Page: 3 of 9

Purpose of issue	SUITABLE FOR INFORMATION	Suitability	S2
Drawn	Checked	Approved	Date
AB	SB	CS	01/02/23
Scale	1:9,000	Size	A3

DCO Application Ref.	APFP Regulation	DCO Document Ref.
TR020001	APFP 5(2)(a)	TR020001/APP/5.03

Drawing Number	Revision
LLADCO-3C-ARP-00-00-DR-YE-0074	P01

© OpenStreetMap (and) contributors, CC-BY-SA



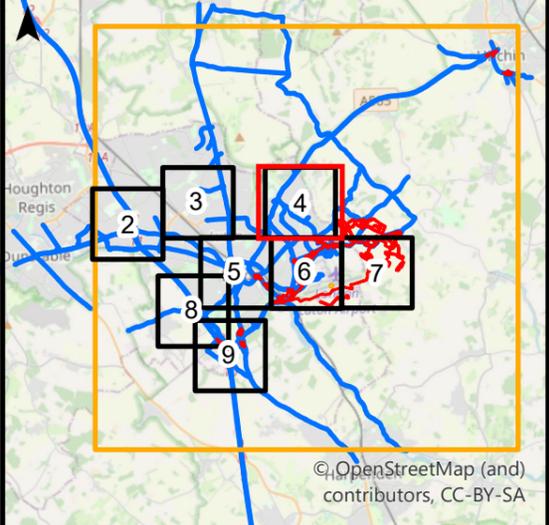
This drawing may contain mapping by permission of Ordnance Survey on behalf of HMSO © Crown Copyright and database rights 2022 Ordnance Survey 0100031673

All structure positions are indicative. The proposed works will be subject to detailed design development. The changes will be within limits of deviation specified in the Development Consent Order.

- Legend**
- Order Limits
  - Grid Area
  - Affected Road Network (ARN)
- Diffusion tubes**
- Luton Rising
  - LBC (Luton Borough Council)
  - London Luton Airport Operations Limited (LLAOL)

Symbol	Definition
*	Tube moved to new location part way through 2019.
	Tube moved to new location prior to the start of the year.
†	Monitoring discontinued at location prior to 2019, data provided for legacy purposes.
§	Insufficient data capture for the full calendar year to generate meaningful annual mean concentration for 2019 (i.e. data capture <25%).

First Issue	AB	SB	CS	01/02/23	P01
Revision History	Drawn	Checked	Approved	Date	Rev.



**Luton Rising**  
 Our airport. Our community. Our planet.  
 Luton Rising  
 Hart House Business Centre  
 Kimpton Road, Luton, LU2 0LA  
 www.lutonrising.org.uk

**London Luton Airport Expansion  
 Development Consent Order**

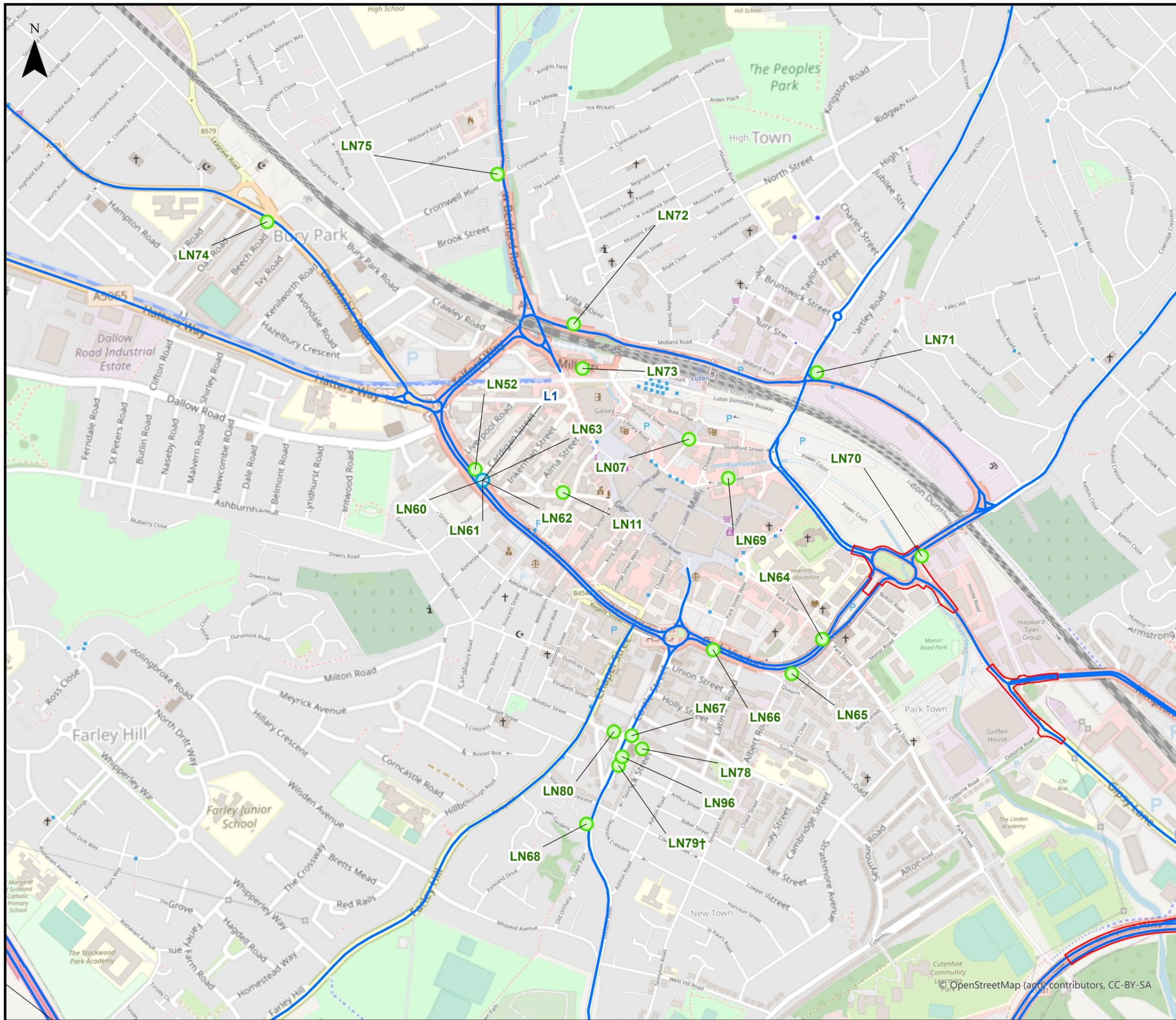
Drawing Title  
 7.2a Air quality monitoring undertaken by Luton Borough Council (LBC), Luton Rising and London Luton Airport Operations Limited (LLAOL)  
 Page: 4 of 9

Purpose of issue	SUITABLE FOR INFORMATION	Suitability	S2
Drawn	Checked	Approved	Date
AB	SB	CS	01/02/23
Scale	1:9,000	Size	A3

DCO Application Ref.	APFP Regulation	DCO Document Ref.
TR020001	APFP 5(2)(a)	TR020001/APP/5.03

Drawing Number	Revision
LLADCO-3C-ARP-00-00-DR-YE-0074	P01
Project - Phase - Originator - Asset/Zone - Sub Asset - Type- Discp. - Number	

© OpenStreetMap (and) contributors, CC-BY-SA



This drawing may contain mapping by permission of Ordnance Survey on behalf of HMSO © Crown Copyright and database rights 2022 Ordnance Survey 0100031673

All structure positions are indicative. The proposed works will be subject to detailed design development. The changes will be within limits of deviation specified in the Development Consent Order.

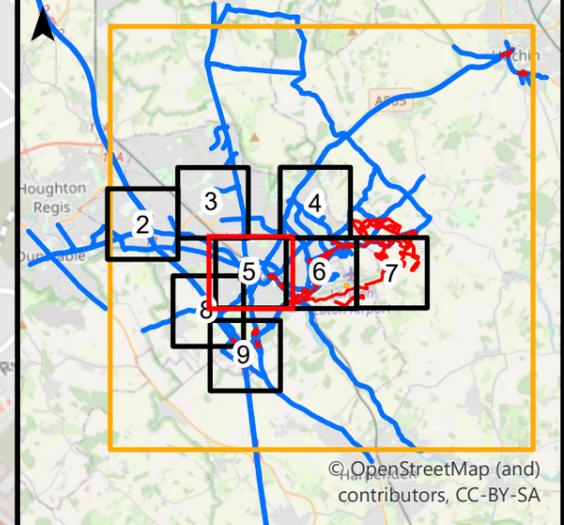
**Legend**

- Order Limits
- Grid Area
- Affected Road Network (ARN)
- Luton Rising
- LBC (Luton Borough Council)
- London Luton Airport Operations Limited (LLAOL)

**Diffusion tubes**

Symbol	Definition
*	Tube moved to new location part way through 2019.
	Tube moved to new location prior to the start of the year.
†	Monitoring discontinued at location prior to 2019, data provided for legacy purposes.
§	Insufficient data capture for the full calendar year to generate meaningful annual mean concentration for 2019 (i.e. data capture <25%).

First Issue	AB	SB	CS	01/02/23	P01
Revision History	Drawn	Checked	Approved	Date	Rev.



**Luton Rising**  
 Our airport. Our community. Our planet.  
 Luton Rising  
 Hart House Business Centre  
 Kimpton Road, Luton, LU2 0LA  
 www.lutonrising.org.uk

**London Luton Airport Expansion Development Consent Order**

Drawing Title  
 7.2a Air quality monitoring undertaken by Luton Borough Council (LBC), Luton Rising and London Luton Airport Operations Limited (LLAOL)  
 Page: 5 of 9

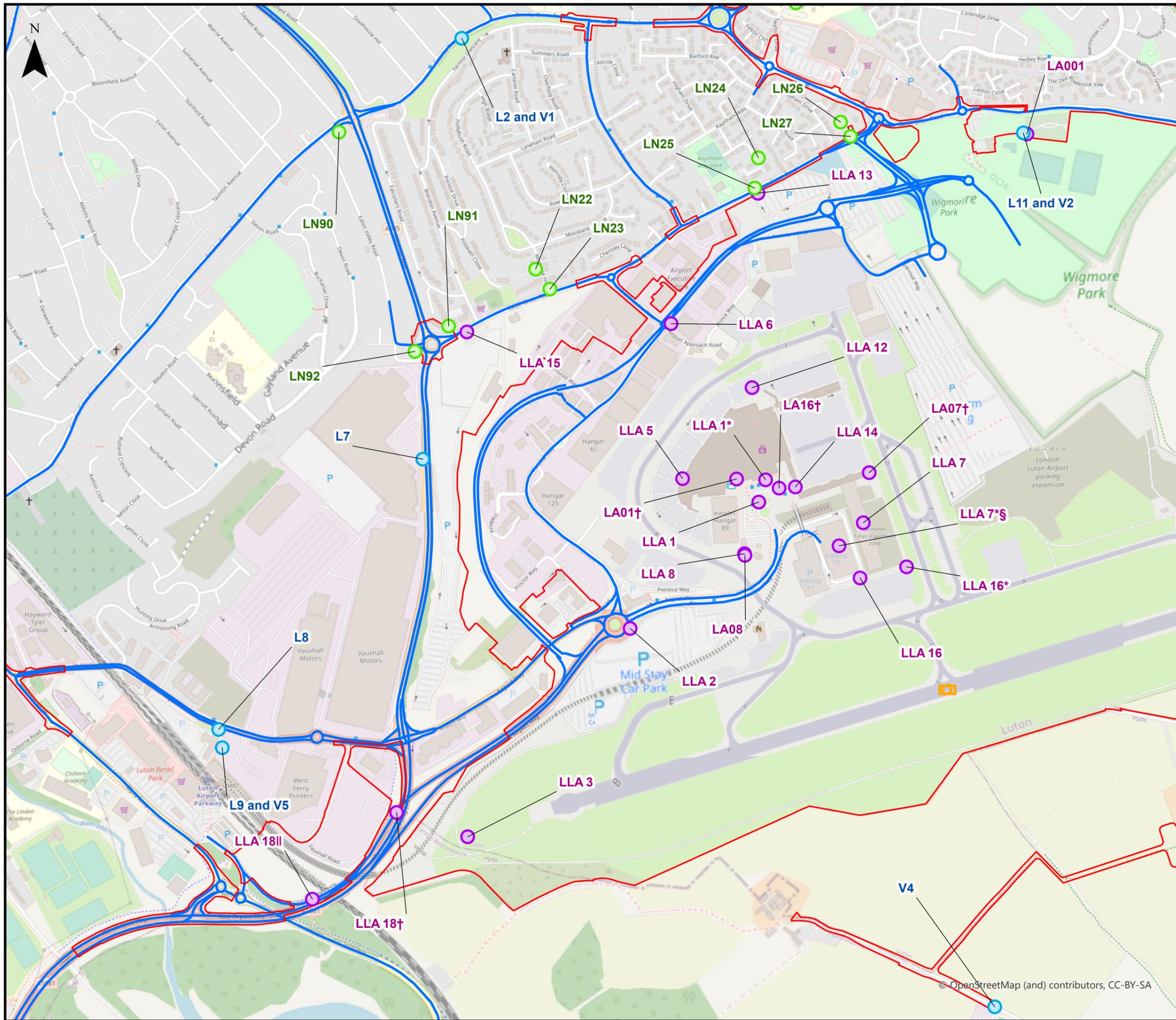
Purpose of issue	SUITABLE FOR INFORMATION	Suitability	S2
Drawn	Checked	Approved	Date
AB	SB	CS	01/02/23
Scale	1:9,000	Size	A3

DCO Application Ref.	APFP Regulation	DCO Document Ref.
TR020001	APFP 5(2)(a)	TR020001/APP/5.03

Drawing Number	Revision
LLADCO-3C-ARP-00-00-DR-YE-0074	P01

Project - Phase - Originator - Asset/Zone - Sub Asset - Type- Discp. - Number

© OpenStreetMap (and) contributors, CC-BY-SA



This drawing may contain mapping by permission of Ordnance Survey on behalf of HMSO © Crown Copyright and database rights 2022 Ordnance Survey 0100031673

All structure positions are indicative. The proposed works will be subject to detailed design development. The changes will be within limits of deviation specified in the Development Consent Order.

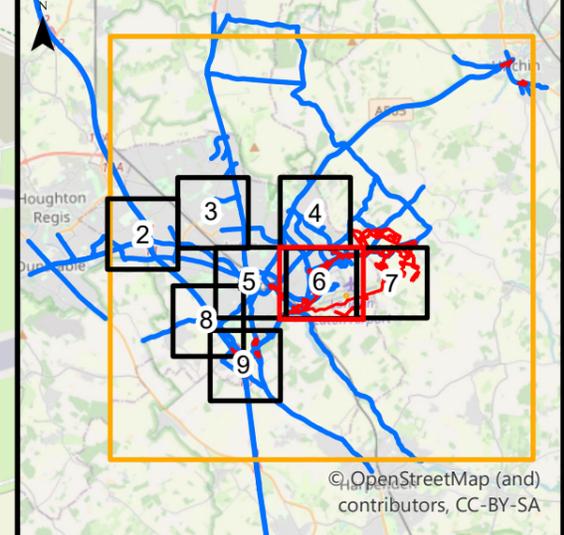
**Legend**

- ▭ Order Limits
- ▭ Grid Area
- Affected Road Network (ARN)
- Luton Rising
- LBC (Luton Borough Council)
- London Luton Airport Operations Limited (LLAOL)

**Diffusion tubes**

Symbol	Definition
*	Tube moved to new location part way through 2019.
	Tube moved to new location prior to the start of the year.
†	Monitoring discontinued at location prior to 2019, data provided for legacy purposes.
§	Insufficient data capture for the full calendar year to generate meaningful annual mean concentration for 2019 (i.e. data capture <25%).

First Issue	AB	SB	CS	01/02/23	P01
Revision History	Drawn	Checked	Approved	Date	Rev.



**Luton Rising**  
 Our airport. Our community. Our planet.  
 Luton Rising  
 Hart House Business Centre  
 Kimpton Road, Luton, LU2 0LA  
 www.lutonrising.org.uk

**London Luton Airport Expansion Development Consent Order**

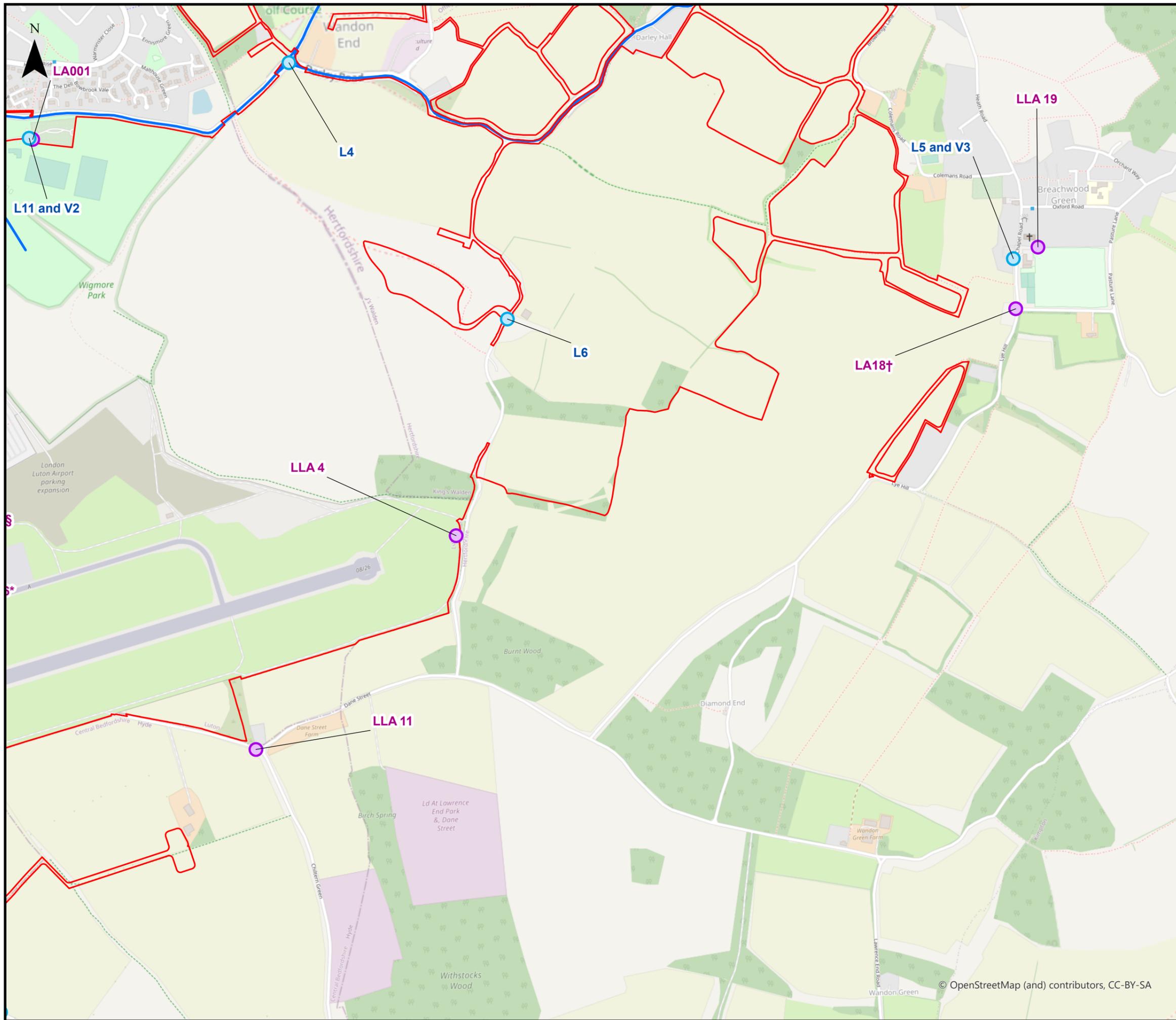
Drawing Title  
 7.2a Air quality monitoring undertaken by Luton Borough Council (LBC), Luton Rising and London Luton Airport Operations Limited (LLAOL)  
 Page: 6 of 9

Purpose of issue				Suitability	
SUITABLE FOR INFORMATION				S2	
Drawn	Checked	Approved	Date	Scale	Size
AB	SB	CS	01/02/23	1:9,000	A3

DCO Application Ref.	APFP Regulation	DCO Document Ref.
TR020001	APFP 5(2)(a)	TR020001/APP/5.03

Drawing Number	Revision
LLADCO-3C-ARP-00-00-DR-YE-0074	P01
Project - Phase - Originator - Asset/Zone - Sub Asset - Type- Discp. - Number	

© OpenStreetMap (and) contributors, CC-BY-SA



This drawing may contain mapping by permission of Ordnance Survey on behalf of HMSO © Crown Copyright and database rights 2022 Ordnance Survey 0100031673

All structure positions are indicative. The proposed works will be subject to detailed design development. The changes will be within limits of deviation specified in the Development Consent Order.

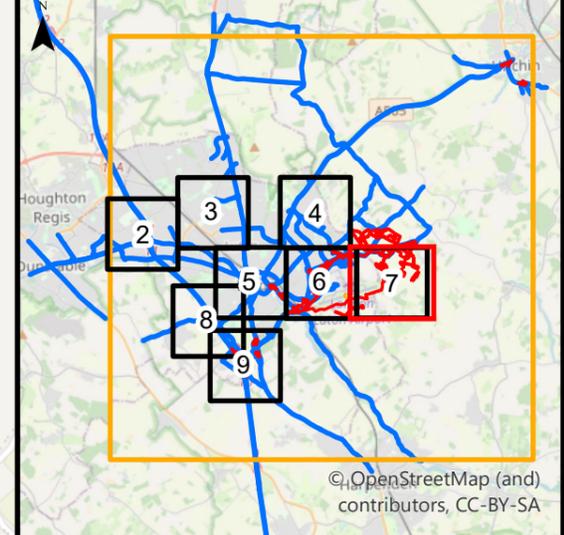
**Legend**

- Order Limits
- Grid Area
- Affected Road Network (ARN)
- Luton Rising
- LBC (Luton Borough Council)
- London Luton Airport Operations Limited (LLAOL)

**Diffusion tubes**

Symbol	Definition
*	Tube moved to new location part way through 2019.
	Tube moved to new location prior to the start of the year.
†	Monitoring discontinued at location prior to 2019, data provided for legacy purposes.
§	Insufficient data capture for the full calendar year to generate meaningful annual mean concentration for 2019 (i.e. data capture <25%).

First Issue	AB	SB	CS	01/02/23	P01
Revision History	Drawn	Checked	Approved	Date	Rev.



**Luton Rising**  
 Our airport. Our community. Our planet.  
 Luton Rising  
 Hart House Business Centre  
 Kimpton Road, Luton, LU2 0LA  
 www.lutonrising.org.uk

**London Luton Airport Expansion Development Consent Order**

Drawing Title  
 7.2a Air quality monitoring undertaken by Luton Borough Council (LBC), Luton Rising and London Luton Airport Operations Limited (LLAOL)  
 Page: 7 of 9

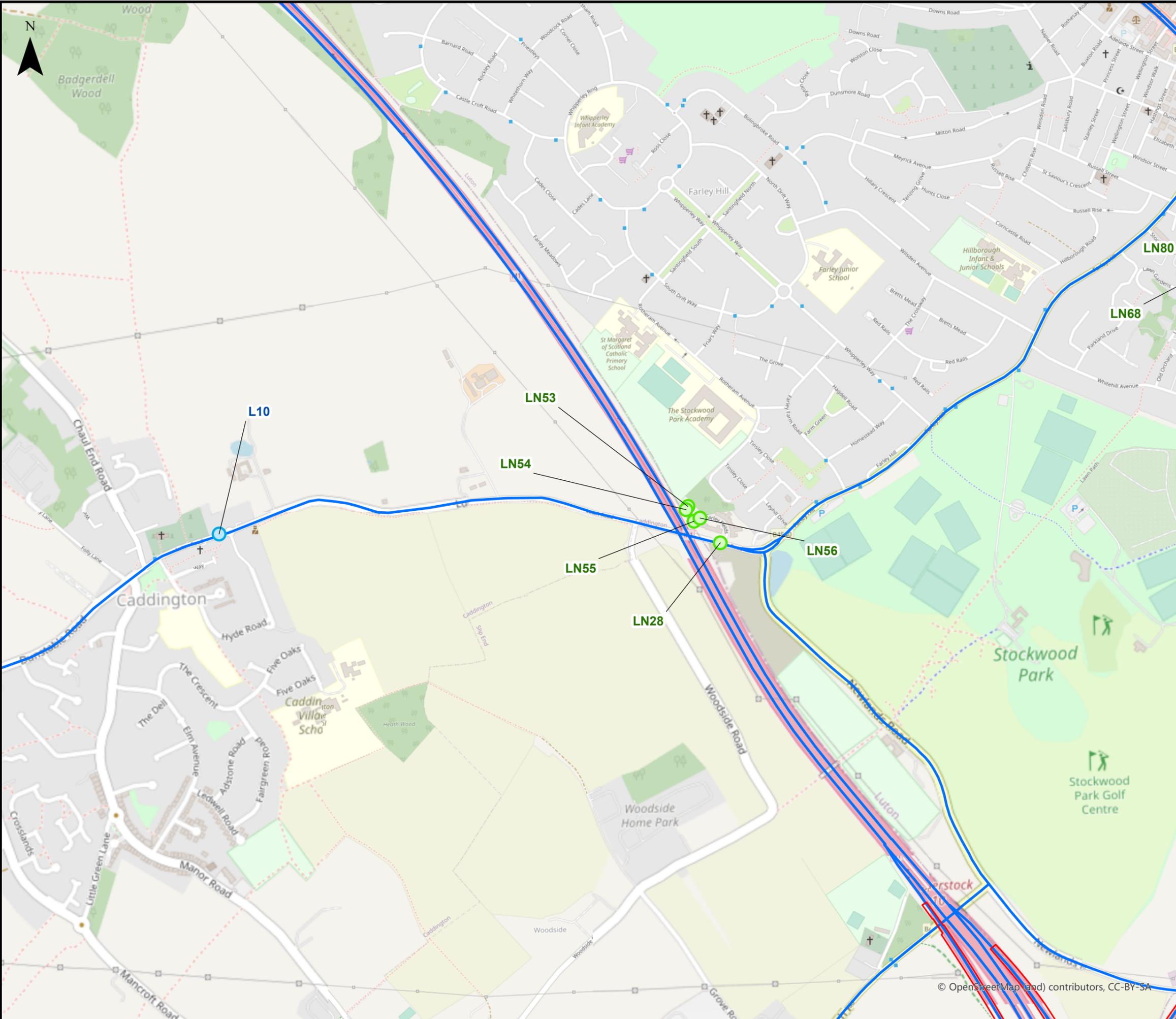
Purpose of issue				Suitability	
SUITABLE FOR INFORMATION				S2	
Drawn	Checked	Approved	Date	Scale	Size
AB	SB	CS	01/02/23	1:9,000	A3

DCO Application Ref.	APFP Regulation	DCO Document Ref.
TR020001	APFP 5(2)(a)	TR020001/APP/5.03

Drawing Number	Revision
LLADCO-3C-ARP-00-00-DR-YE-0074	P01

Project - Phase - Originator - Asset/Zone - Sub Asset - Type - Discp. - Number

© OpenStreetMap (and) contributors, CC-BY-SA

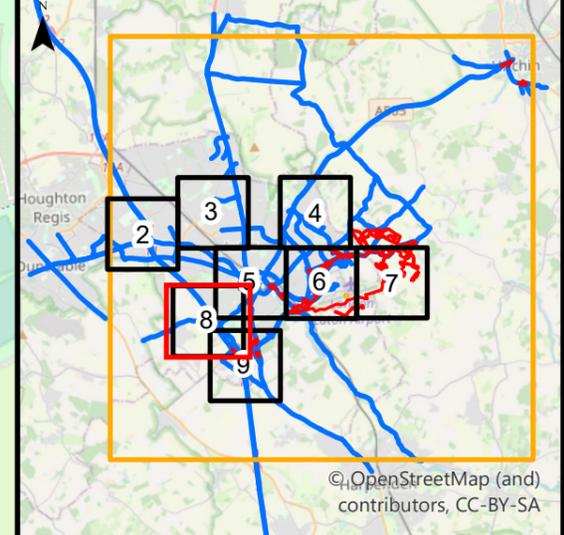


This drawing may contain mapping by permission of Ordnance Survey on behalf of HMSO © Crown Copyright and database rights 2022 Ordnance Survey 0100031673  
 All structure positions are indicative. The proposed works will be subject to detailed design development. The changes will be within limits of deviation specified in the Development Consent Order.

- Legend**
- Order Limits
  - Grid Area
  - Affected Road Network (ARN)
- Diffusion tubes**
- Luton Rising
  - LBC (Luton Borough Council)
  - London Luton Airport Operations Limited (LLAOL)

Symbol	Definition
*	Tube moved to new location part way through 2019.
	Tube moved to new location prior to the start of the year.
†	Monitoring discontinued at location prior to 2019, data provided for legacy purposes.
§	Insufficient data capture for the full calendar year to generate meaningful annual mean concentration for 2019 (i.e. data capture <25%).

First Issue	AB	SB	CS	01/02/23	P01
Revision History	Drawn	Checked	Approved	Date	Rev.



**Luton Rising**  
 Our airport. Our community. Our planet.  
 Luton Rising  
 Hart House Business Centre  
 Kimpton Road, Luton, LU2 0LA  
 www.lutonrising.org.uk

**London Luton Airport Expansion  
 Development Consent Order**

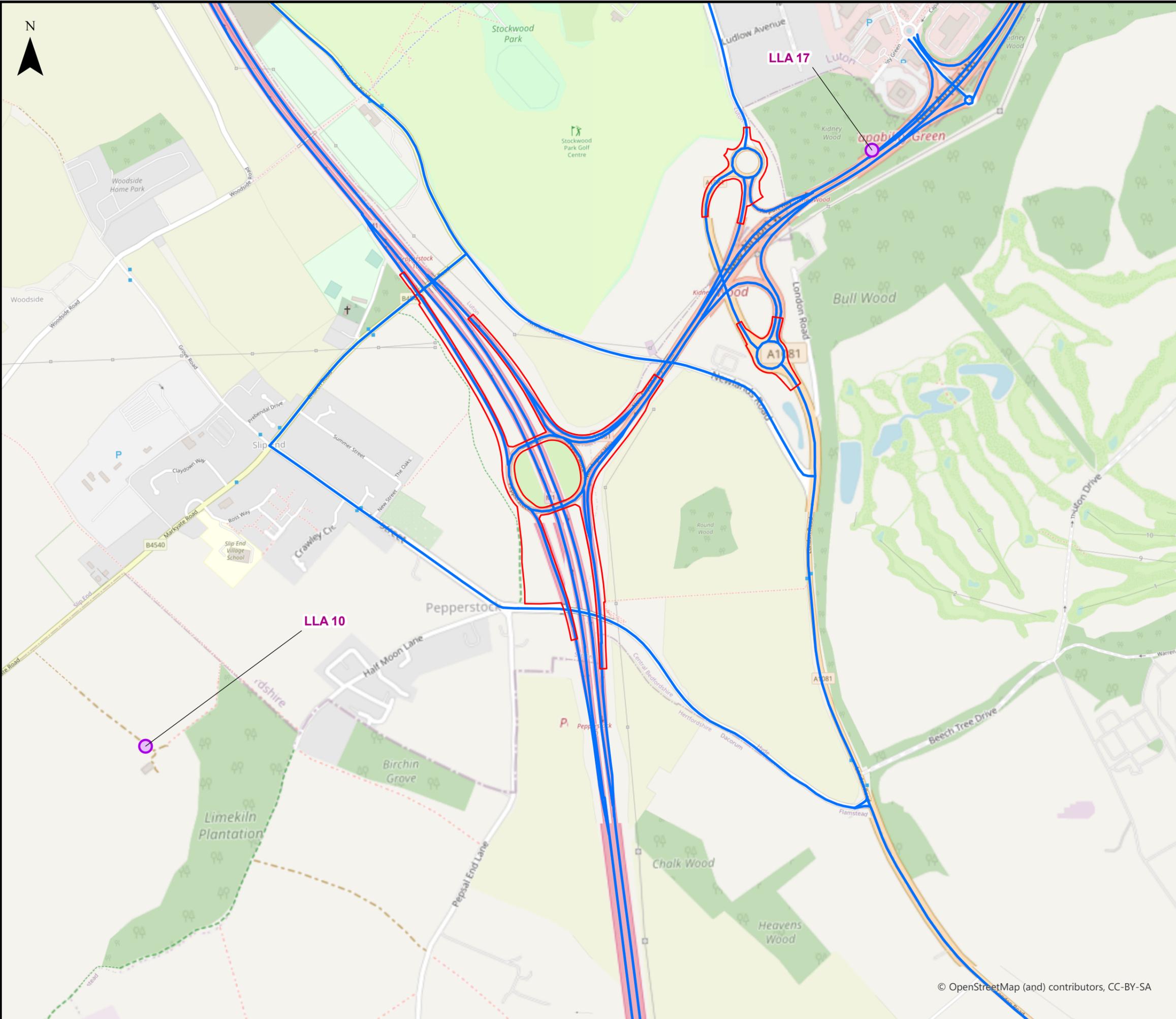
Drawing Title  
 7.2a Air quality monitoring undertaken by Luton Borough Council (LBC), Luton Rising and London Luton Airport Operations Limited (LLAOL)  
 Page: 8 of 9

Purpose of issue				Suitability	
SUITABLE FOR INFORMATION				S2	
Drawn	Checked	Approved	Date	Scale	Size
AB	SB	CS	01/02/23	1:9,000	A3

DCO Application Ref.	APFP Regulation	DCO Document Ref.
TR020001	APFP 5(2)(a)	TR020001/APP/5.03

Drawing Number	Revision
LLADCO-3C-ARP-00-00-DR-YE-0074	P01
Project - Phase - Originator - Asset/Zone - Sub Asset - Type- Discp. - Number	

© OpenStreetMap (and) contributors, CC-BY-SA



This drawing may contain mapping by permission of Ordnance Survey on behalf of HMSO © Crown Copyright and database rights 2022 Ordnance Survey 0100031673

All structure positions are indicative. The proposed works will be subject to detailed design development. The changes will be within limits of deviation specified in the Development Consent Order.

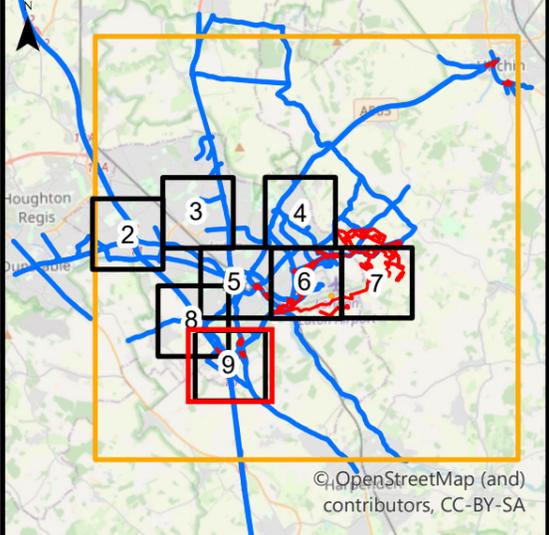
**Legend**

- Order Limits
- Grid Area
- Affected Road Network (ARN)
- Luton Rising
- LBC (Luton Borough Council)
- London Luton Airport Operations Limited (LLAOL)

**Diffusion tubes**

Symbol	Definition
*	Tube moved to new location part way through 2019.
	Tube moved to new location prior to the start of the year.
†	Monitoring discontinued at location prior to 2019, data provided for legacy purposes.
§	Insufficient data capture for the full calendar year to generate meaningful annual mean concentration for 2019 (i.e. data capture <25%).

First Issue	AB	SB	CS	01/02/23	P01
Revision History	Drawn	Checked	Approved	Date	Rev.



**Luton Rising**  
 Our airport. Our community. Our planet.  
 Luton Rising  
 Hart House Business Centre  
 Kimpton Road, Luton, LU2 0LA  
 www.lutonrising.org.uk

**London Luton Airport Expansion Development Consent Order**

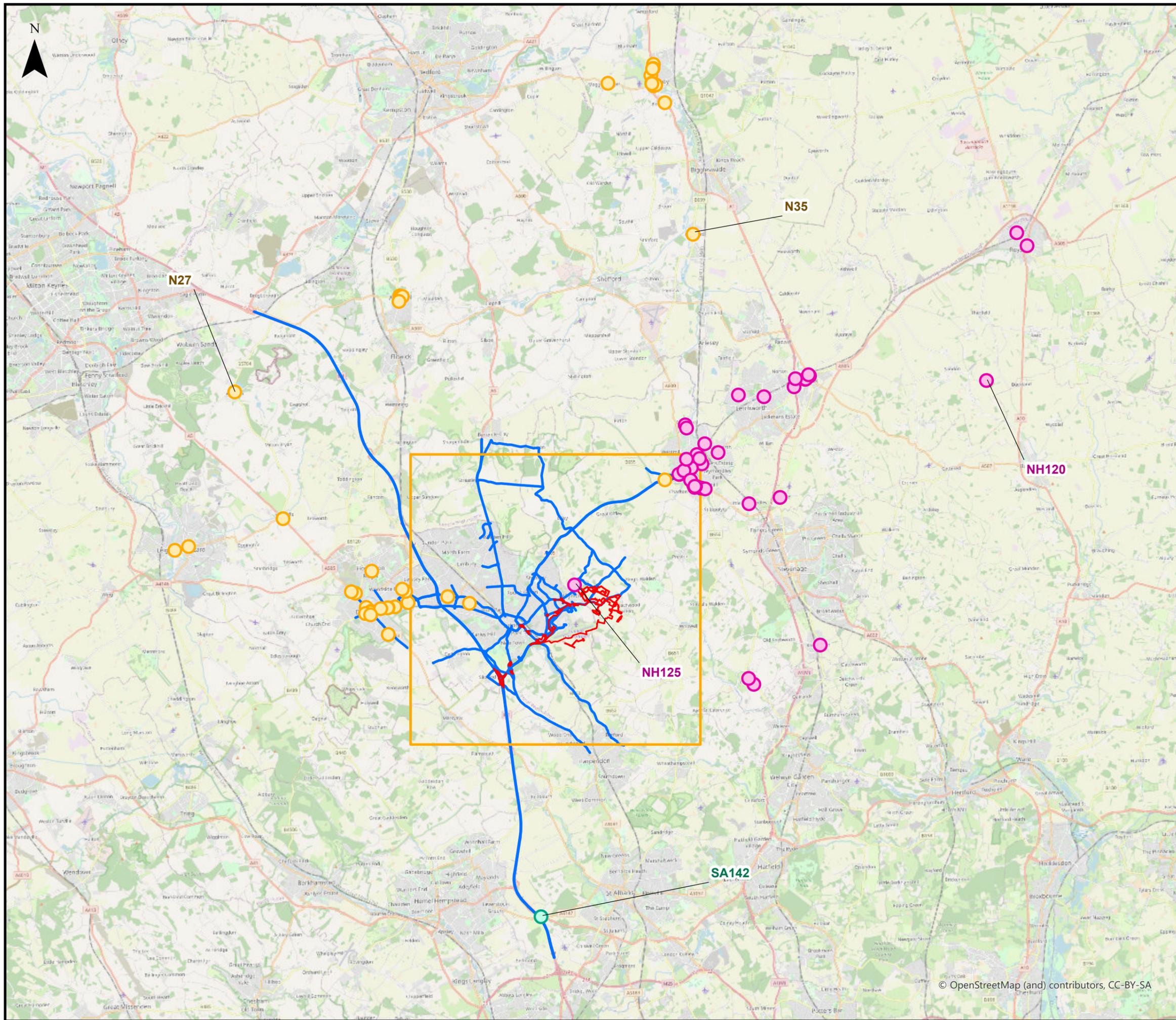
Drawing Title  
 7.2a Air quality monitoring undertaken by Luton Borough Council (LBC), Luton Rising and London Luton Airport Operations Limited (LLAOL)  
 Page: 9 of 9

Purpose of issue				Suitability	
<b>SUITABLE FOR INFORMATION</b>				S2	
Drawn	Checked	Approved	Date	Scale	Size
AB	SB	CS	01/02/23	1:9,000	A3

DCO Application Ref.	APFP Regulation	DCO Document Ref.
TR020001	APFP 5(2)(a)	TR020001/APP/5.03

Drawing Number	Revision
LLADCO-3C-ARP-00-00-DR-YE-0074	P01

© OpenStreetMap (and) contributors, CC-BY-SA



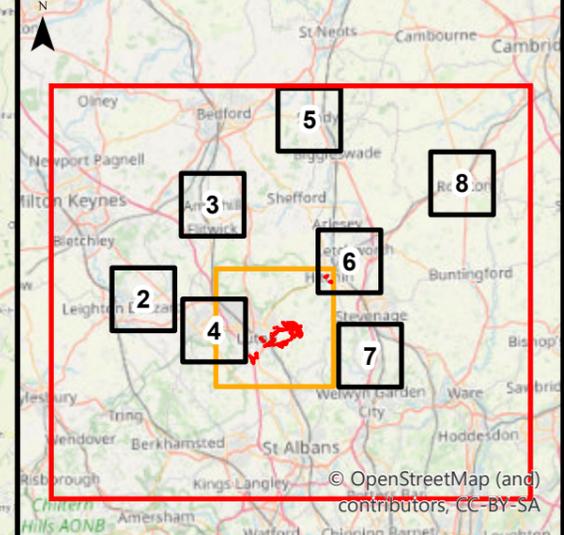
This drawing may contain mapping by permission of Ordnance Survey on behalf of HMSO © Crown Copyright and database rights 2022 Ordnance Survey 0100031673

All structure positions are indicative. The proposed works will be subject to detailed design development. The changes will be within limits of deviation specified in the Development Consent Order.

**Legend**

- Order Limits
  - Grid Area
  - Affected Road Network (ARN)
- Monitoring Locations**
- Central Bedfordshire Council (CBC)
  - North Hertfordshire District Council (NHDC)
  - St Albans City District Council (SACDC)

First Issue	AB	SB	CS	01/02/23	P01
Revision History	Drawn	Checked	Approved	Date	Rev.



**Luton Rising** Our airport. Our community. Our planet.

Luton Rising  
Hart House Business Centre  
Kimpton Road, Luton, LU2 0LA  
www.lutonrising.org.uk

**London Luton Airport Expansion  
Development Consent Order**

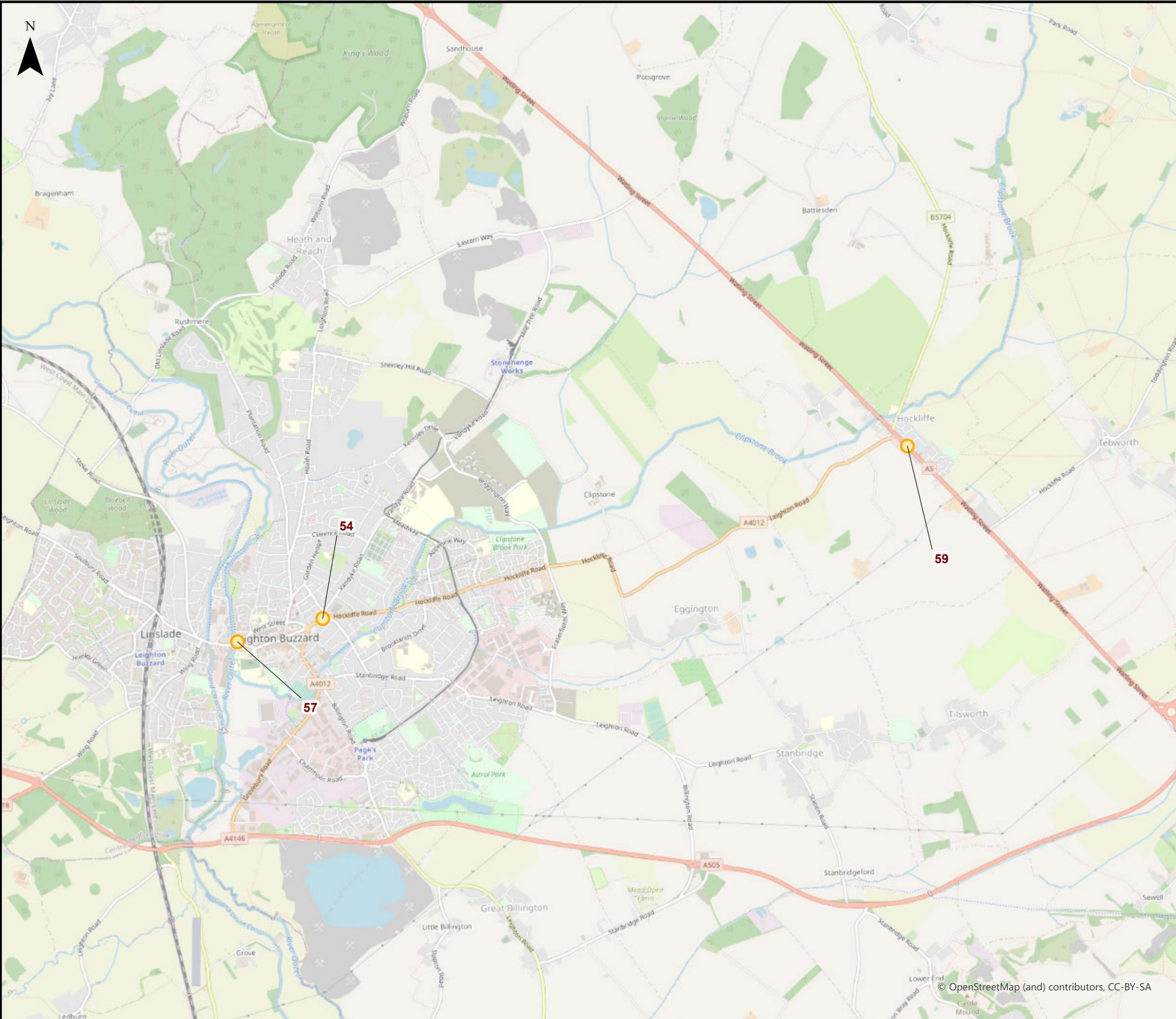
Drawing Title  
Figure 7.2b Air quality monitoring undertaken by Central Bedfordshire Council (CBC) North Hertfordshire District Council (NHDC) and St Albans City District Council (SACDC)  
Page: 1 of 8

Purpose of issue				Suitability	
SUITABLE FOR INFORMATION				S2	
Drawn	Checked	Approved	Date	Scale	Size
AB	SB	CS	01/02/23	1:185,000	A3

DCO Application Ref.	APFP Regulation	DCO Document Ref.
TR020001	APFP 5(2)(a)	TR020001/APP/5.03

Drawing Number	Revision
LLADCO-3C-ARP-00-00-DR-YE-0109	P01

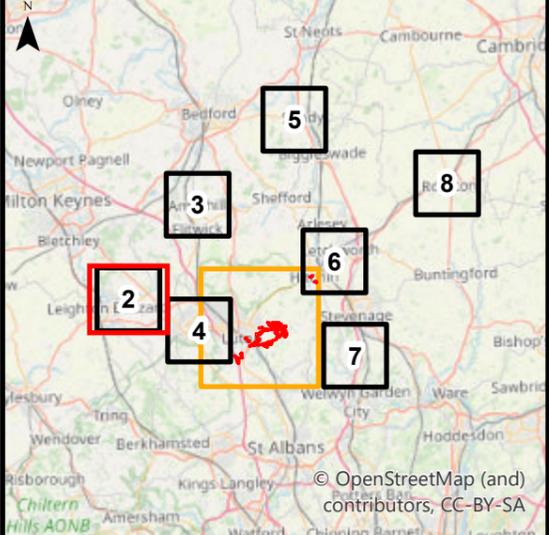
© OpenStreetMap (and) contributors, CC-BY-SA



This drawing may contain mapping by permission of Ordnance Survey on behalf of HMSO © Crown Copyright and database rights 2022 Ordnance Survey 0100031673  
 All structure positions are indicative. The proposed works will be subject to detailed design development. The changes will be within limits of deviation specified in the Development Consent Order.

- Legend**
- Order Limits
  - Grid Area
  - Affected Road Network (ARN)
- Monitoring Locations**
- Central Bedfordshire Council (CBC)
  - North Hertfordshire District Council (NHDC)
  - St Albans City District Council (SACDC)

First Issue	AB	SB	CS	01/02/23	P01
Revision History	Drawn	Checked	Approved	Date	Rev.



**Luton Rising**  
 Our airport. Our community. Our planet.  
 Luton Rising  
 Hart House Business Centre  
 Kimpton Road, Luton, LU2 0LA  
 www.lutonrising.org.uk

**London Luton Airport Expansion  
 Development Consent Order**

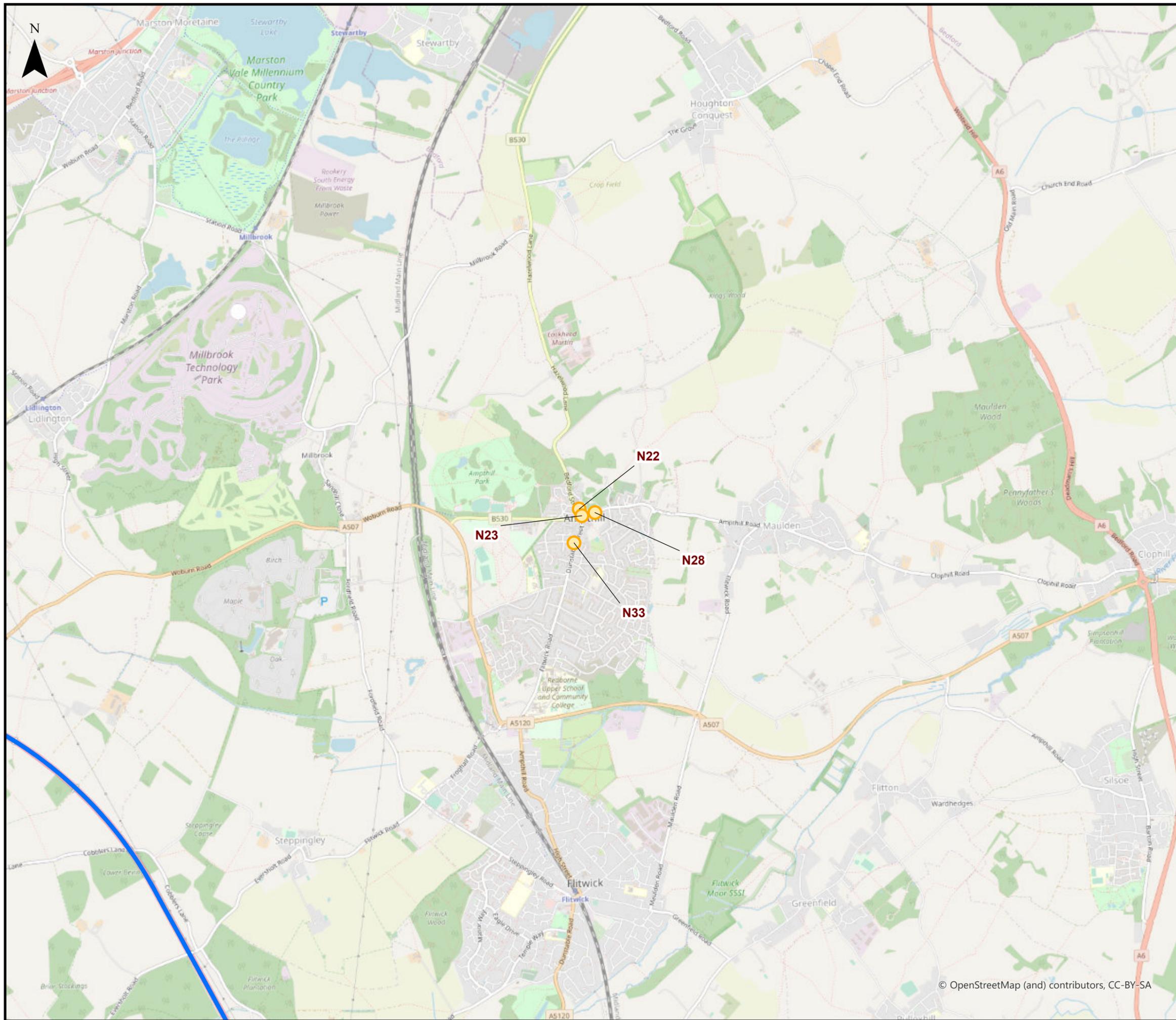
Drawing Title  
 Figure 7.2b Air quality monitoring undertaken by Central Bedfordshire Council (CBC) North Hertfordshire District Council (NHDC) and St Albans City District Council (SACDC)  
 Page: 2 of 8

Purpose of issue				Suitability	
<b>SUITABLE FOR INFORMATION</b>				S2	
Drawn	Checked	Approved	Date	Scale	Size
AB	SB	CS	01/02/23	1:30,000	A3

DCO Application Ref.	APFP Regulation	DCO Document Ref.
TR020001	APFP 5(2)(a)	TR020001/APP/5.03

Drawing Number	Revision
LLADCO-3C-ARP-00-00-DR-YE-0109	P01
Project - Phase - Originator - Asset/Zone - Sub Asset - Type- Discp. - Number	

© OpenStreetMap (and) contributors, CC-BY-SA



This drawing may contain mapping by permission of Ordnance Survey on behalf of HMSO © Crown Copyright and database rights 2022 Ordnance Survey 0100031673

All structure positions are indicative. The proposed works will be subject to detailed design development. The changes will be within limits of deviation specified in the Development Consent Order.

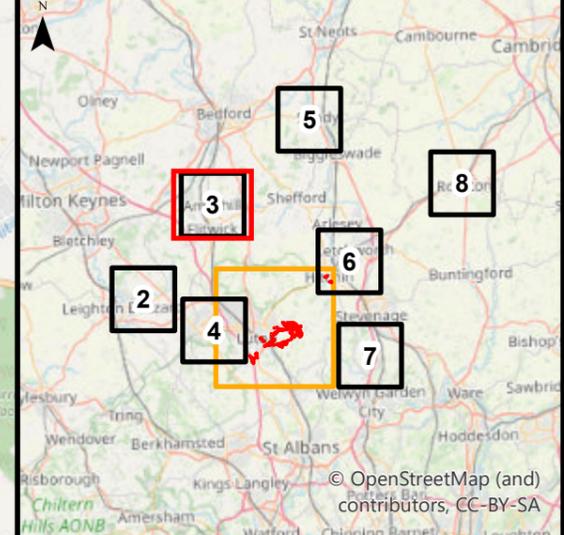
**Legend**

- Order Limits
- Grid Area
- Affected Road Network (ARN)

**Monitoring Locations**

- Central Bedfordshire Council (CBC)
- North Hertfordshire District Council (NHDC)
- St Albans City District Council (SACDC)

First Issue	AB	SB	CS	01/02/23	P01
Revision History	Drawn	Checked	Approved	Date	Rev.



**Luton Rising**  
 Our airport. Our community. Our planet.  
 Luton Rising  
 Hart House Business Centre  
 Kimpton Road, Luton, LU2 0LA  
 www.lutonrising.org.uk

**London Luton Airport Expansion  
 Development Consent Order**

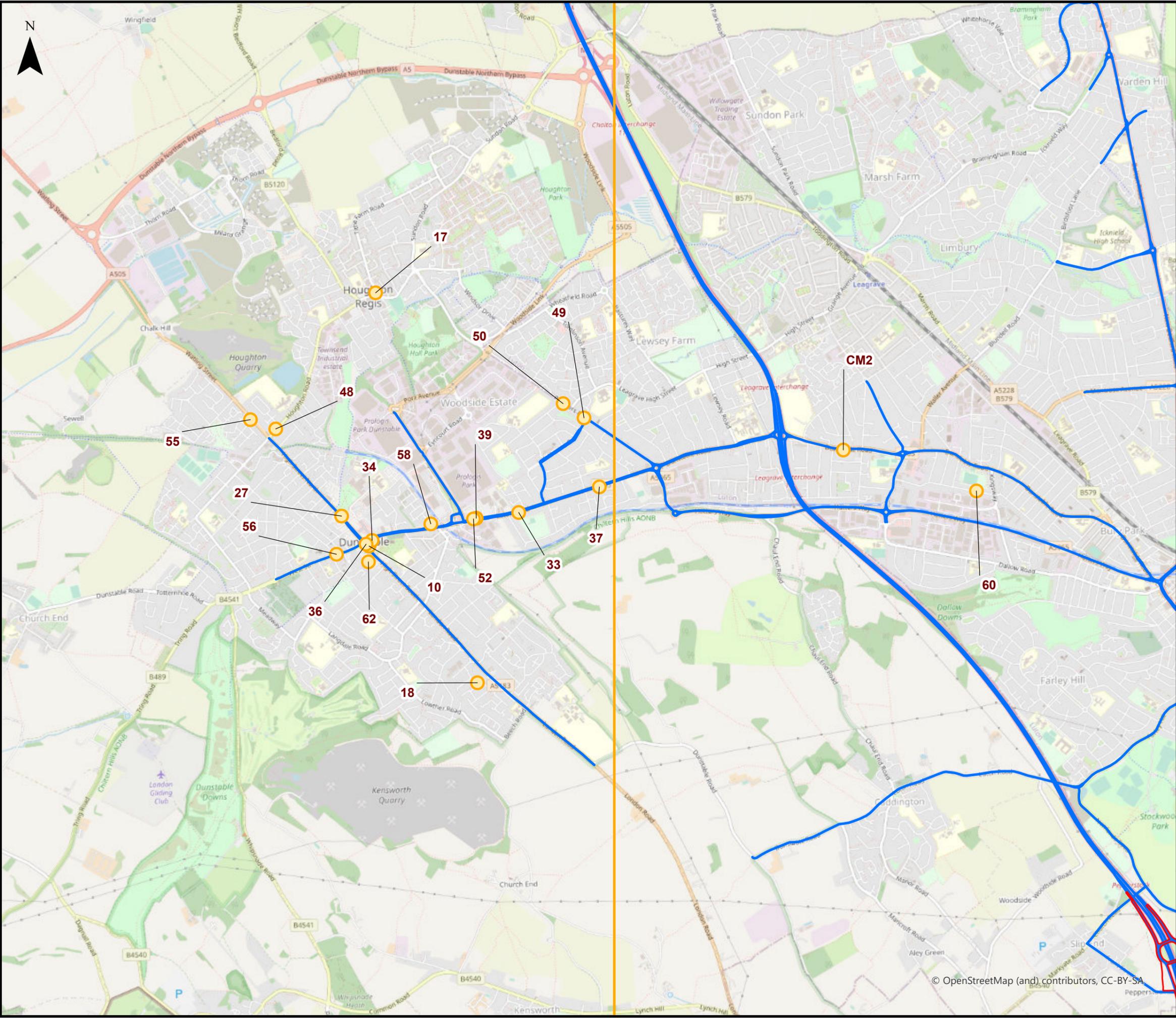
Drawing Title  
 Figure 7.2b Air quality monitoring undertaken by Central Bedfordshire Council (CBC) North Hertfordshire District Council (NHDC) and St Albans City District Council (SACDC)  
 Page: 3 of 8

Purpose of issue				Suitability	
SUITABLE FOR INFORMATION				S2	
Drawn	Checked	Approved	Date	Scale	Size
AB	SB	CS	01/02/23	1:30,000	A3

DCO Application Ref.	APFP Regulation	DCO Document Ref.
TR020001	APFP 5(2)(a)	TR020001/APP/5.03

Drawing Number	Revision
LLADCO-3C-ARP-00-00-DR-YE-0109	P01

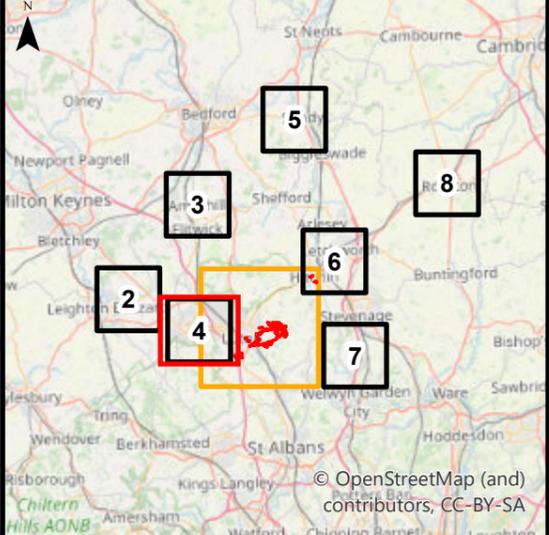
© OpenStreetMap (and) contributors, CC-BY-SA



This drawing may contain mapping by permission of Ordnance Survey on behalf of HMSO © Crown Copyright and database rights 2022 Ordnance Survey 0100031673  
 All structure positions are indicative. The proposed works will be subject to detailed design development. The changes will be within limits of deviation specified in the Development Consent Order.

- Legend**
- Order Limits
  - Grid Area
  - Affected Road Network (ARN)
- Monitoring Locations**
- Central Bedfordshire Council (CBC)
  - North Hertfordshire District Council (NHDC)
  - St Albans City District Council (SACDC)

First Issue	AB	SB	CS	01/02/23	P01
Revision History	Drawn	Checked	Approved	Date	Rev.



**Luton Rising**  
 Our airport. Our community. Our planet.  
 Luton Rising  
 Hart House Business Centre  
 Kimpton Road, Luton, LU2 0LA  
 www.lutonrising.org.uk

**London Luton Airport Expansion  
 Development Consent Order**

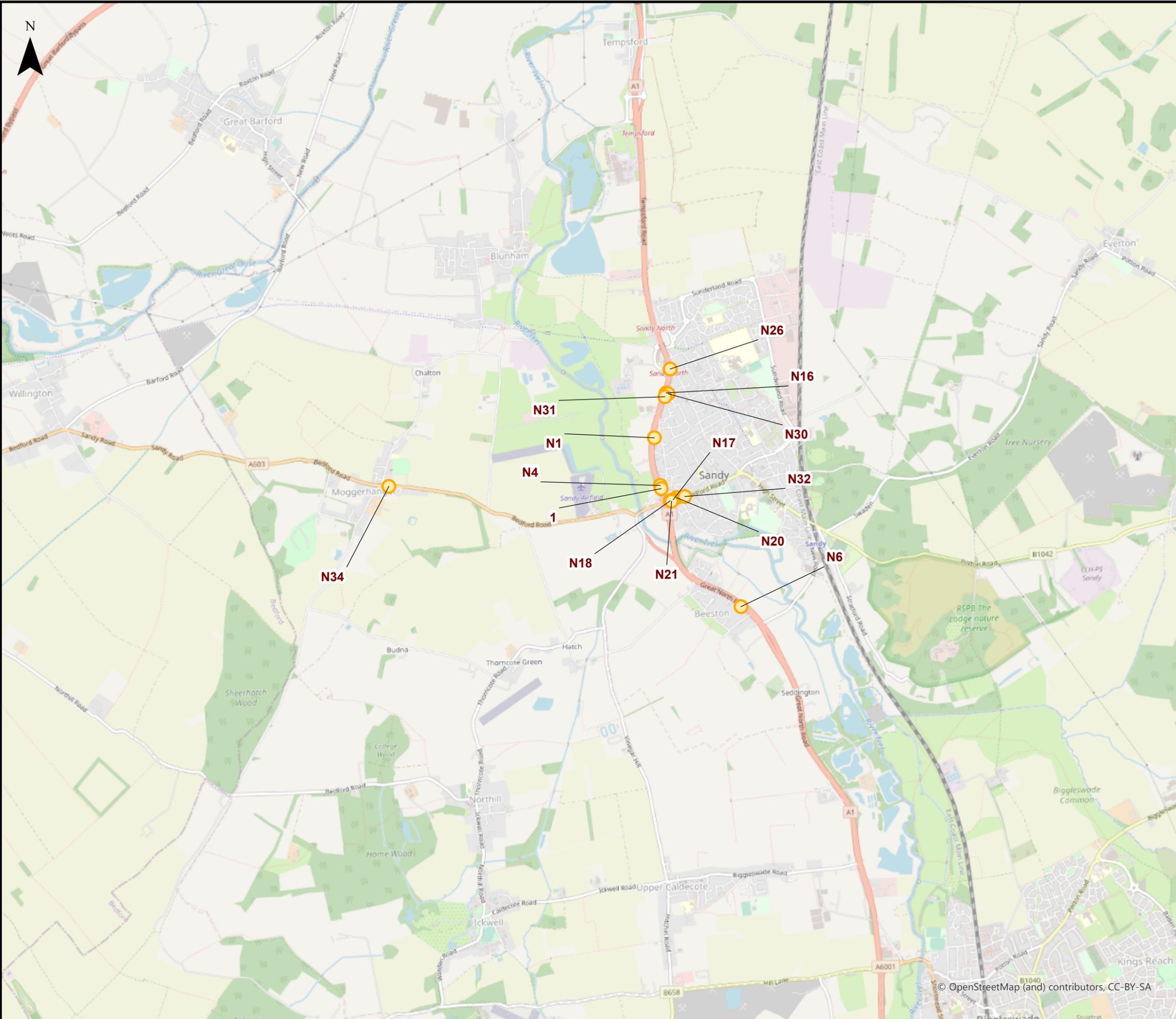
Drawing Title  
 Figure 7.2b Air quality monitoring undertaken by Central Bedfordshire Council (CBC) North Hertfordshire District Council (NHDC) and St Albans City District Council (SACDC)  
 Page: 4 of 8

Purpose of issue				Suitability	
SUITABLE FOR INFORMATION				S2	
Drawn	Checked	Approved	Date	Scale	Size
AB	SB	CS	01/02/23	1:30,000	A3

DCO Application Ref.	APFP Regulation	DCO Document Ref.
TR020001	APFP 5(2)(a)	TR020001/APP/5.03

Drawing Number	Revision
LLADCO-3C-ARP-00-00-DR-YE-0109	P01
Project - Phase - Originator - Asset/Zone - Sub Asset - Type- Discp. - Number	

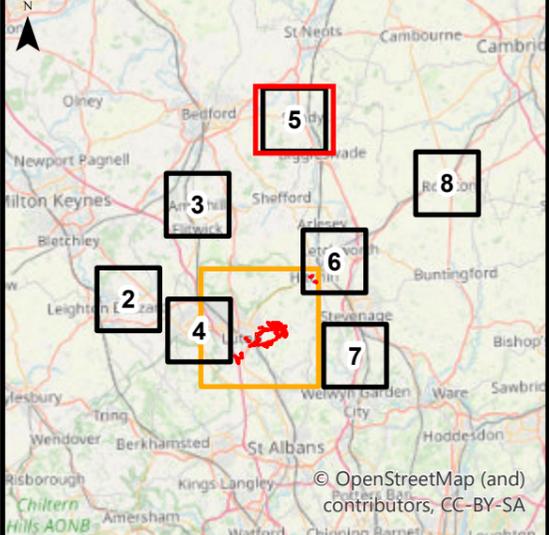
© OpenStreetMap (and) contributors, CC-BY-SA



This drawing may contain mapping by permission of Ordnance Survey on behalf of HMSO © Crown Copyright and database rights 2022 Ordnance Survey 0100031673  
 All structure positions are indicative. The proposed works will be subject to detailed design development. The changes will be within limits of deviation specified in the Development Consent Order.

- Legend**
- Order Limits
  - Grid Area
  - Affected Road Network (ARN)
- Monitoring Locations**
- Central Bedfordshire Council (CBC)
  - North Hertfordshire District Council (NHDC)
  - St Albans City District Council (SACDC)

First Issue	AB	SB	CS	01/02/23	P01
Revision History	Drawn	Checked	Approved	Date	Rev.



**Luton Rising**  
 Our airport. Our community. Our planet.  
 Luton Rising  
 Hart House Business Centre  
 Kimpton Road, Luton, LU2 0LA  
 www.lutonrising.org.uk

**London Luton Airport Expansion  
 Development Consent Order**

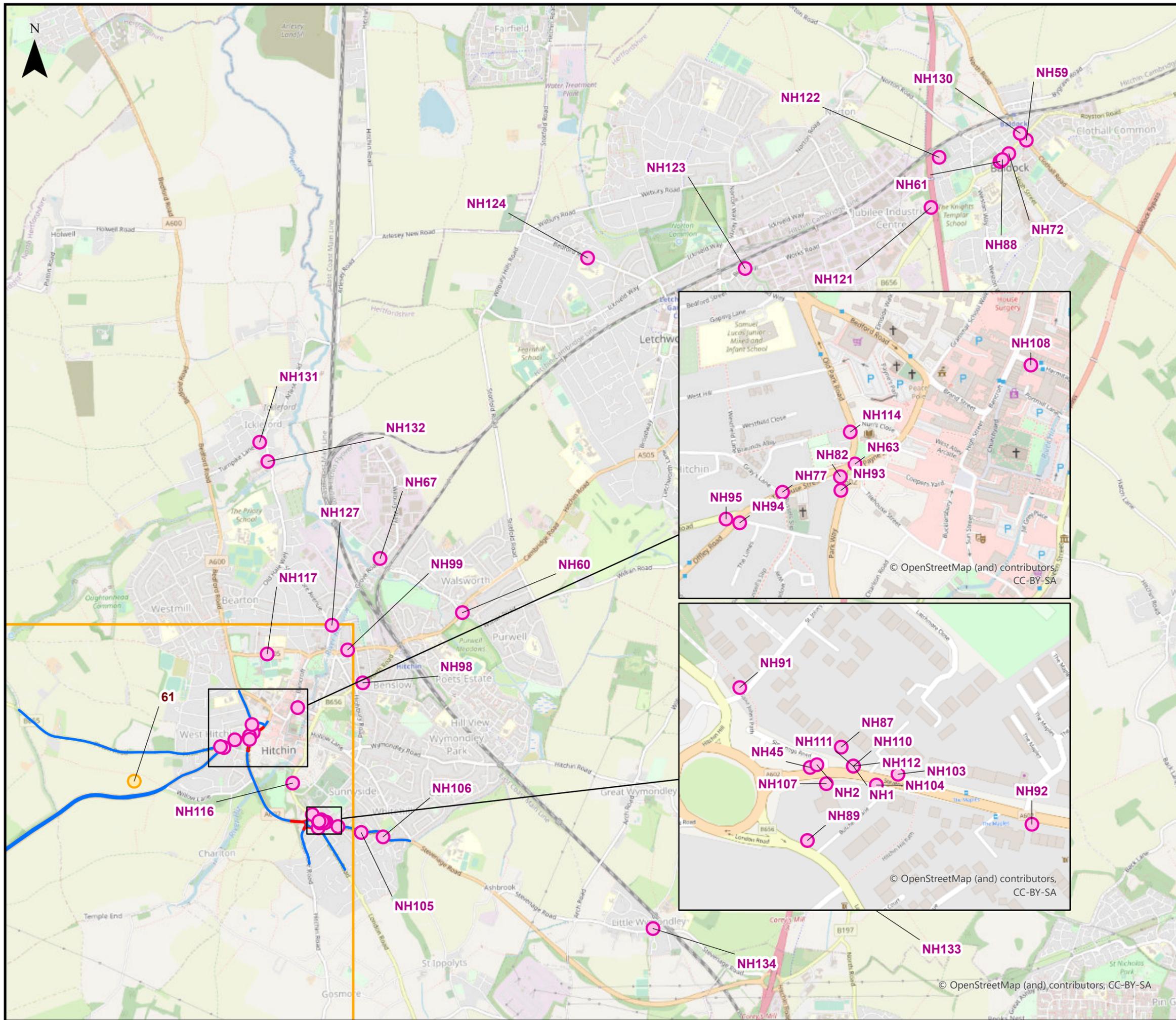
Drawing Title  
 Figure 7.2b Air quality monitoring undertaken by Central Bedfordshire Council (CBC) North Hertfordshire District Council (NHDC) and St Albans City District Council (SACDC)  
 Page: 5 of 8

Purpose of issue	SUITABLE FOR INFORMATION	Suitability	S2
Drawn	Checked	Approved	Date
AB	SB	CS	01/02/23
Scale	1:30,000	Size	A3

DCO Application Ref.	APFP Regulation	DCO Document Ref.
TR020001	APFP 5(2)(a)	TR020001/APP/5.03

Drawing Number	Revision
LLADCO-3C-ARP-00-00-DR-YE-0109	P01
Project - Phase - Originator - Asset/Zone - Sub Asset - Type- Discp. - Number	

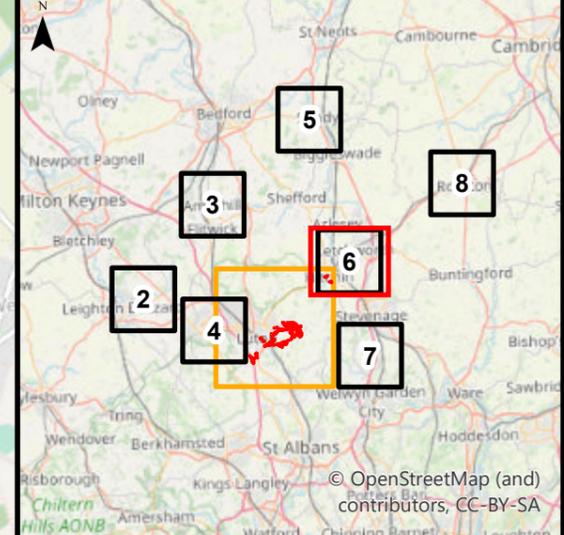
© OpenStreetMap (and) contributors, CC-BY-SA



This drawing may contain mapping by permission of Ordnance Survey on behalf of HMSO © Crown Copyright and database rights 2022 Ordnance Survey 0100031673  
 All structure positions are indicative. The proposed works will be subject to detailed design development. The changes will be within limits of deviation specified in the Development Consent Order.

- Legend**
- Order Limits
  - Grid Area
  - Affected Road Network (ARN)
- Monitoring Locations**
- Central Bedfordshire Council (CBC)
  - North Hertfordshire District Council (NHDC)
  - St Albans City District Council (SACDC)

First Issue	AB	SB	CS	01/02/23	P01
Revision History	Drawn	Checked	Approved	Date	Rev.



**Luton Rising**  
 Our airport. Our community. Our planet.  
 Luton Rising  
 Hart House Business Centre  
 Kimpton Road, Luton, LU2 0LA  
 www.lutonrising.org.uk

**London Luton Airport Expansion  
 Development Consent Order**

Drawing Title  
 Figure 7.2b Air quality monitoring undertaken by Central Bedfordshire Council (CBC) North Hertfordshire District Council (NHDC) and St Albans City District Council (SACDC)  
 Page: 6 of 8

Purpose of issue				Suitability	
SUITABLE FOR INFORMATION				S2	
Drawn	Checked	Approved	Date	Scale	Size
AB	SB	CS	01/02/23	1:30,000	A3

DCO Application Ref.	APFP Regulation	DCO Document Ref.
TR020001	APFP 5(2)(a)	TR020001/APP/5.03

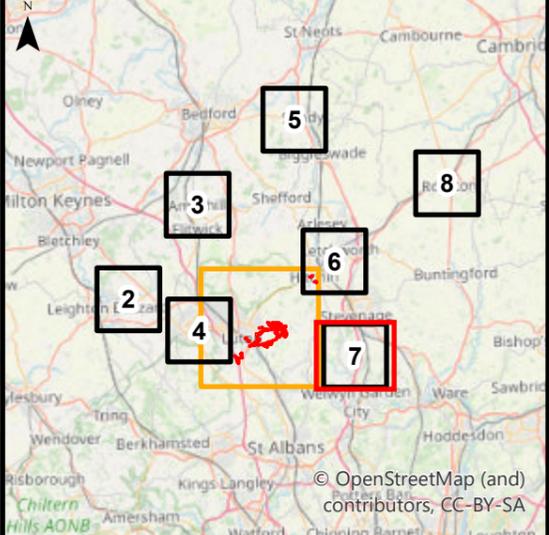
Drawing Number	Revision
LLADCO-3C-ARP-00-00-DR-YE-0109	P01
Project - Phase - Originator - Asset/Zone - Sub Asset - Type- Discp. - Number	



This drawing may contain mapping by permission of Ordnance Survey on behalf of HMSO © Crown Copyright and database rights 2022 Ordnance Survey 0100031673  
 All structure positions are indicative. The proposed works will be subject to detailed design development. The changes will be within limits of deviation specified in the Development Consent Order.

- Legend**
- Order Limits
  - Grid Area
  - Affected Road Network (ARN)
- Monitoring Locations**
- Central Bedfordshire Council (CBC)
  - North Hertfordshire District Council (NHDC)
  - St Albans City District Council (SACDC)

First Issue	AB	SB	CS	01/02/23	P01
Revision History	Drawn	Checked	Approved	Date	Rev.



**Luton Rising**  
 Our airport. Our community. Our planet.  
 Luton Rising  
 Hart House Business Centre  
 Kimpton Road, Luton, LU2 0LA  
 www.lutonrising.org.uk

**London Luton Airport Expansion  
 Development Consent Order**

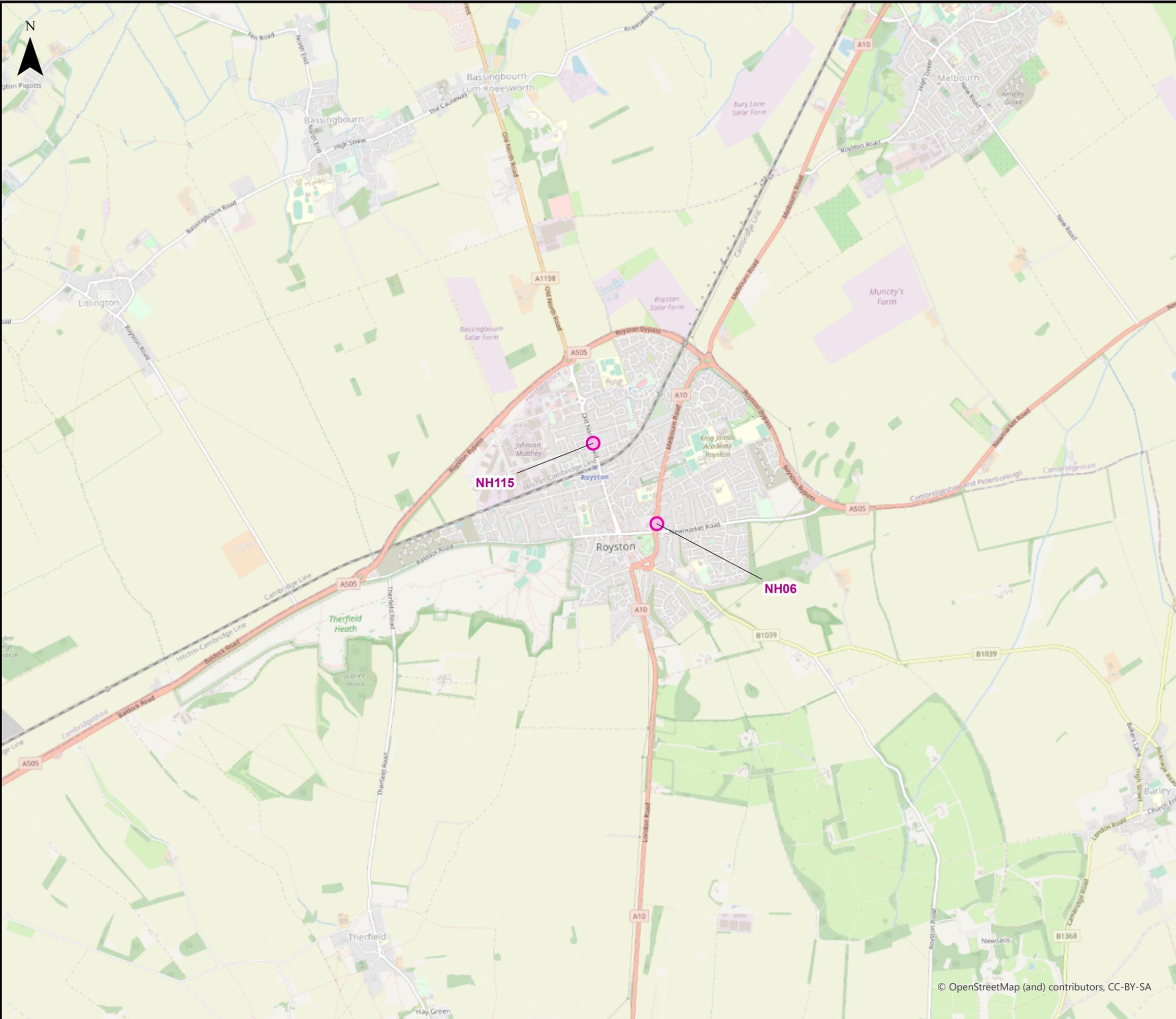
Drawing Title  
 Figure 7.2b Air quality monitoring undertaken by Central Bedfordshire Council (CBC) North Hertfordshire District Council (NHDC) and St Albans City District Council (SACDC)  
 Page: 7 of 8

Purpose of issue				Suitability	
SUITABLE FOR INFORMATION				S2	
Drawn	Checked	Approved	Date	Scale	Size
AB	SB	CS	01/02/23	1:30,000	A3

DCO Application Ref.	APFP Regulation	DCO Document Ref.
TR020001	APFP 5(2)(a)	TR020001/APP/5.03

Drawing Number	Revision
LLADCO-3C-ARP-00-00-DR-YE-0109	P01
Project - Phase - Originator - Asset/Zone - Sub Asset - Type- Discp. - Number	

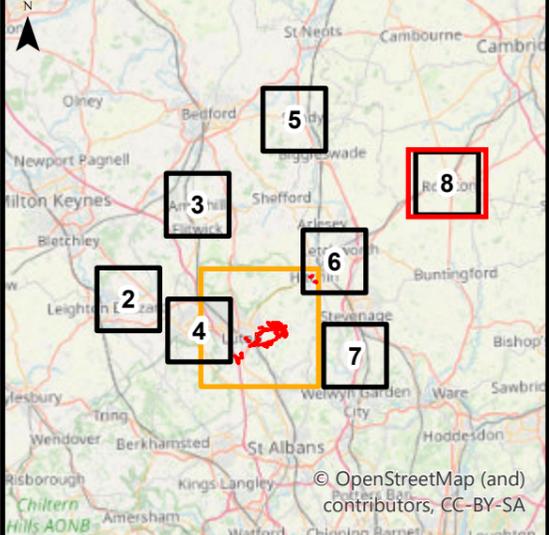
© OpenStreetMap (and) contributors, CC-BY-SA



This drawing may contain mapping by permission of Ordnance Survey on behalf of HMSO © Crown Copyright and database rights 2022 Ordnance Survey 0100031673  
 All structure positions are indicative. The proposed works will be subject to detailed design development. The changes will be within limits of deviation specified in the Development Consent Order.

- Legend**
- Order Limits
  - Grid Area
  - Affected Road Network (ARN)
- Monitoring Locations**
- Central Bedfordshire Council (CBC)
  - North Hertfordshire District Council (NHDC)
  - St Albans City District Council (SACDC)

First Issue	AB	SB	CS	01/02/23	P01
Revision History	Drawn	Checked	Approved	Date	Rev.



**Luton Rising**  
 Our airport. Our community. Our planet.  
 Luton Rising  
 Hart House Business Centre  
 Kimpton Road, Luton, LU2 0LA  
 www.lutonrising.org.uk

**London Luton Airport Expansion  
 Development Consent Order**

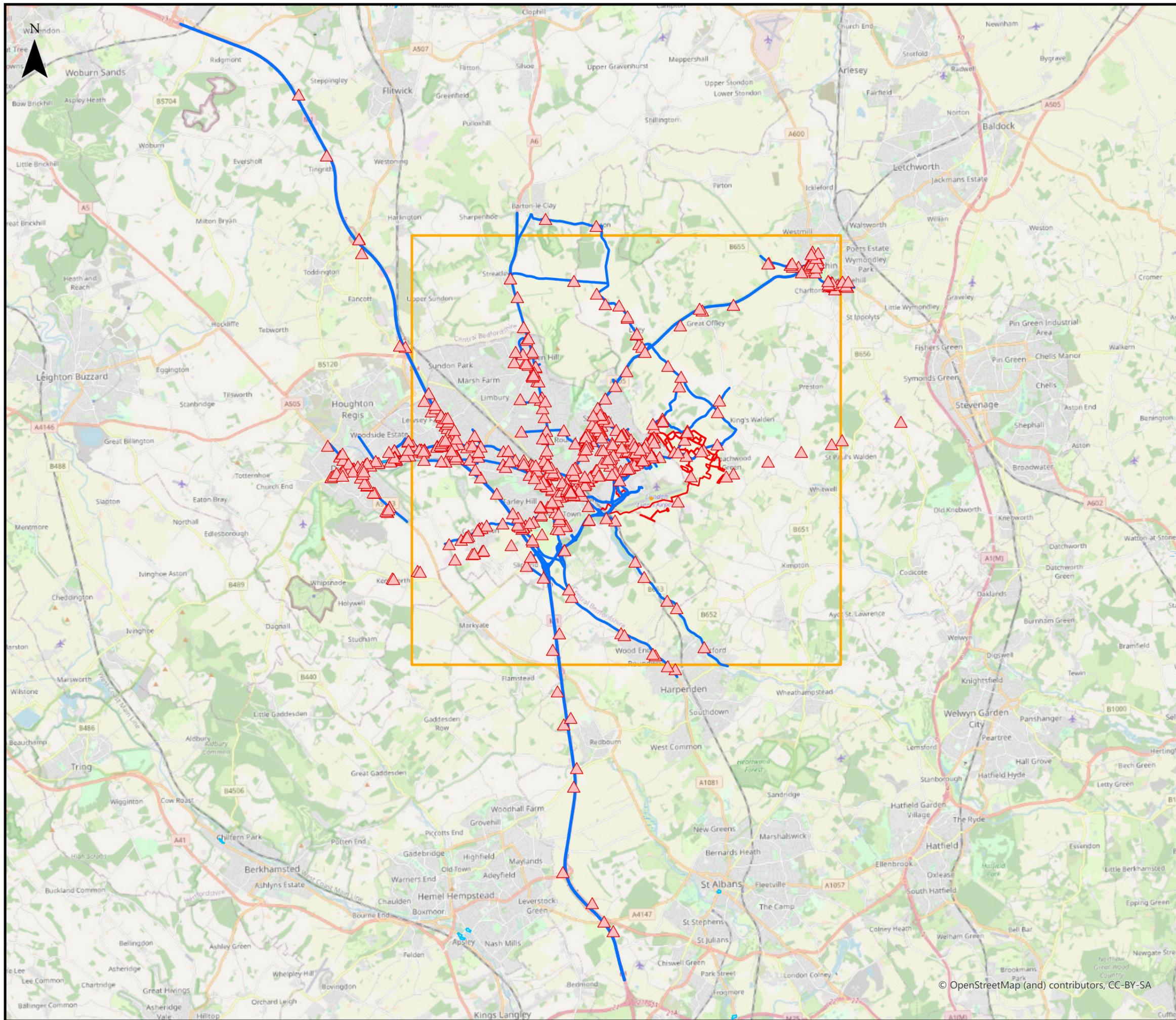
Drawing Title  
 Figure 7.2b Air quality monitoring undertaken by Central Bedfordshire Council (CBC) North Hertfordshire District Council (NHDC) and St Albans City District Council (SACDC)  
 Page: 8 of 8

Purpose of issue				Suitability	
<b>SUITABLE FOR INFORMATION</b>				S2	
Drawn	Checked	Approved	Date	Scale	Size
AB	SB	CS	01/02/23	1:30,000	A3

DCO Application Ref.	APFP Regulation	DCO Document Ref.
TR020001	APFP 5(2)(a)	TR020001/APP/5.03

Drawing Number	Revision
LLADCO-3C-ARP-00-00-DR-YE-0109	P01

© OpenStreetMap (and) contributors, CC-BY-SA



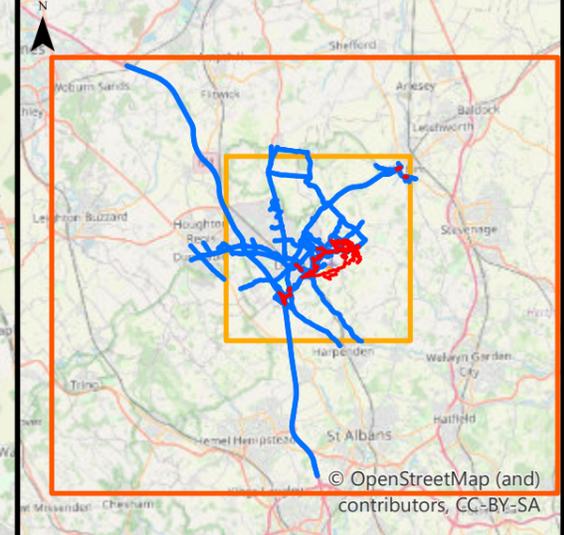
This drawing may contain mapping by permission of Ordnance Survey on behalf of HMSO © Crown Copyright and database rights 2022 Ordnance Survey 0100031673

All structure positions are indicative. The proposed works will be subject to detailed design development. The changes will be within limits of deviation specified in the Development Consent Order.

**Legend**

- Order Limits
- Grid Area
- Affected Road Network (ARN)
- ▲ Modelled Human Receptors
- Air Quality Management Areas (AQMAs)

First Issue	AB	SB	CS	01/02/23	P01
Revision History	Drawn	Checked	Approved	Date	Rev.



**Luton Rising**  
 Our airport. Our community. Our planet.  
 Luton Rising  
 Hart House Business Centre  
 Kimpton Road, Luton, LU2 0LA  
 www.lutonrising.org.uk

**London Luton Airport Expansion  
 Development Consent Order**

Drawing Title  
**Figure 7.3a Modelled Human Receptors**

Purpose of issue <b>SUITABLE FOR INFORMATION</b>				Suitability S2	
Drawn AB	Checked SB	Approved CS	Date 01/02/23	Scale 1:125,000	Size A3
DCO Application Ref. TR020001		APFP Regulation APFP 5(2)(a)		DCO Document Ref. TR020001/APP/5.03	
Drawing Number LLADCO-3C-ARP-00-00-DR-YE-0509					Revision P01
Project - Phase - Originator - Asset/Zone - Sub Asset - Type- Discp. - Number					

© OpenStreetMap (and) contributors, CC-BY-SA